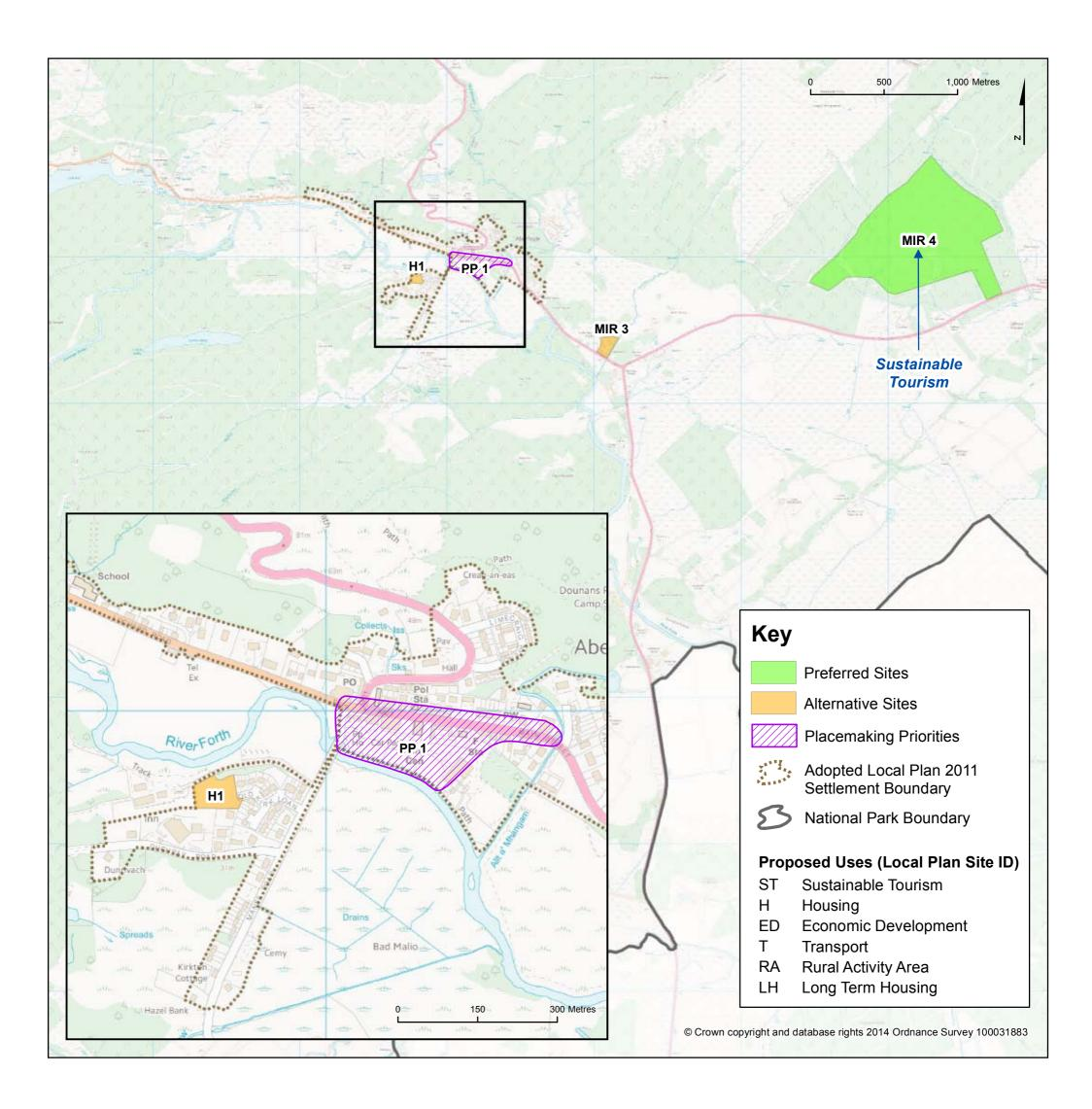
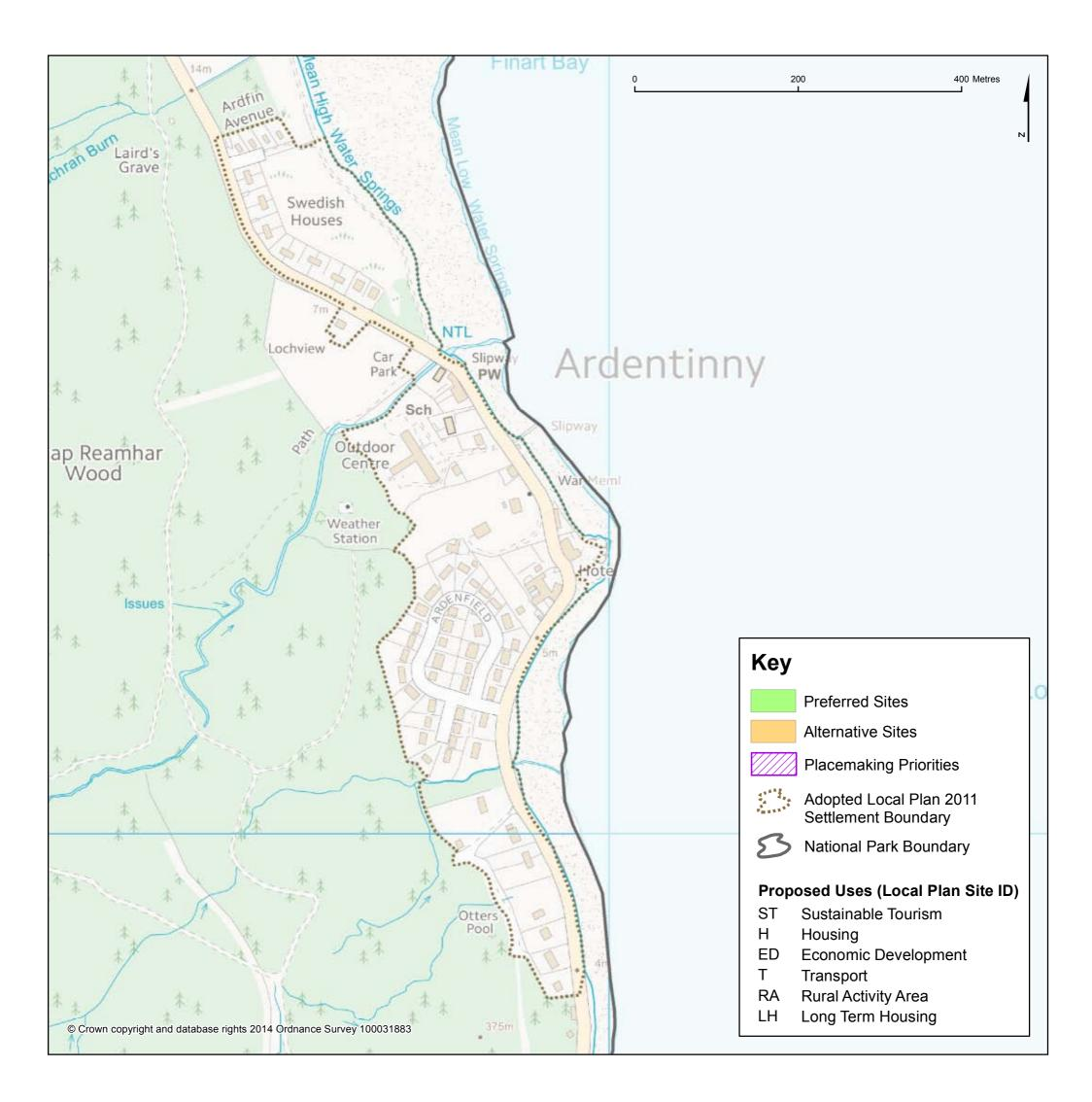


6. Maps of Potential Development Sites

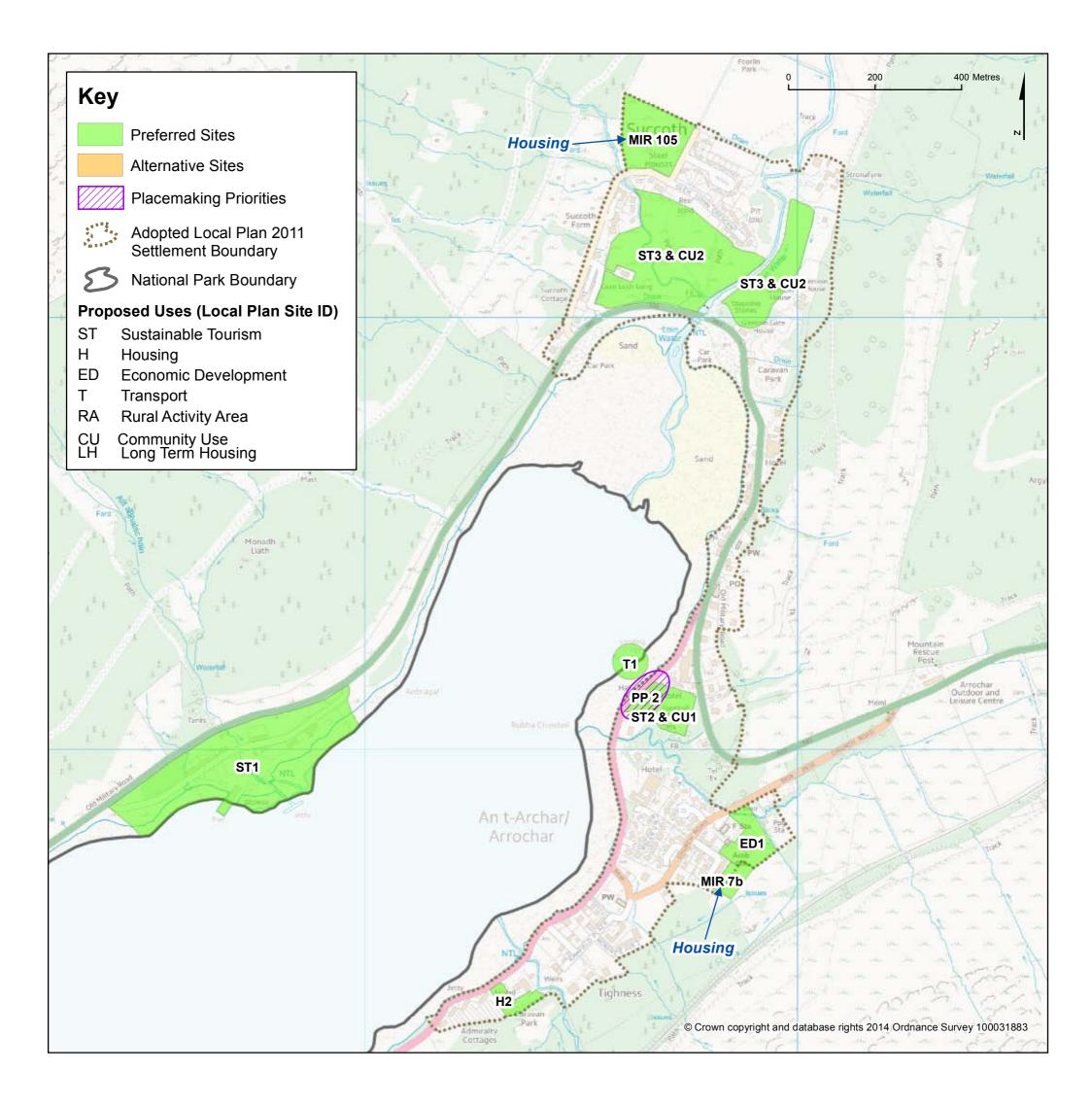




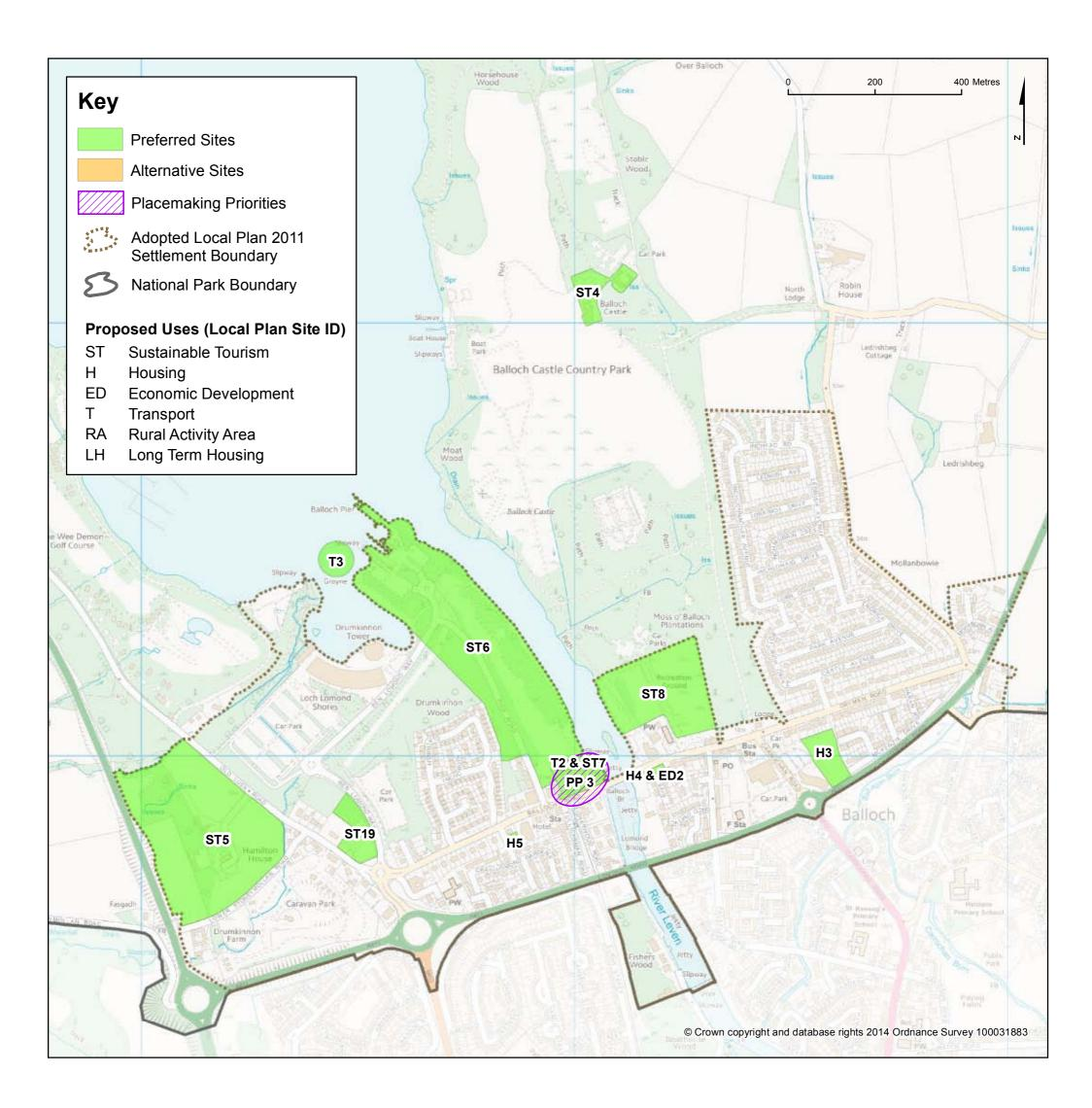
Development Sites - Map 2: Ardentinny







Map 4: Balloch

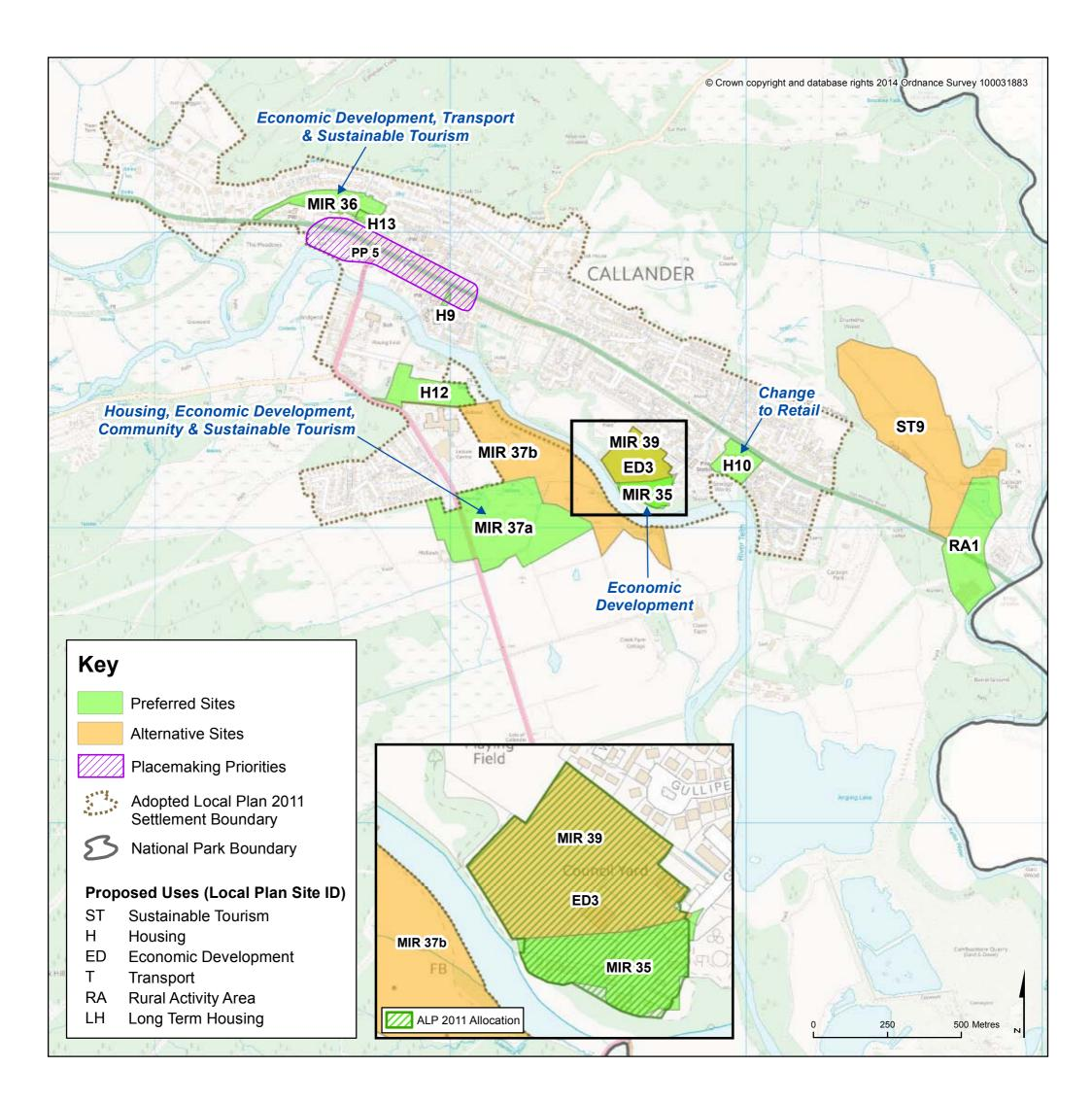




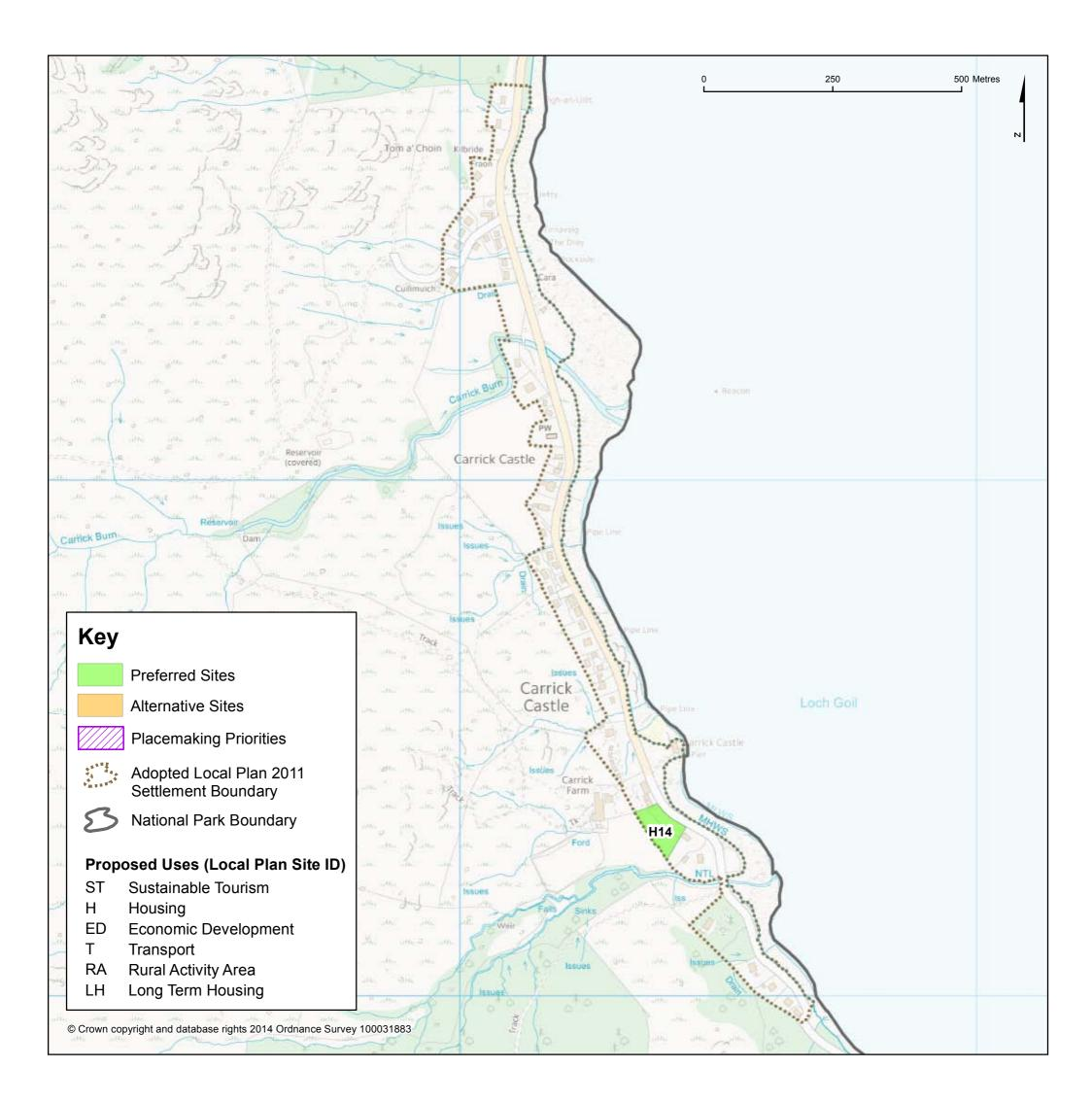


| ST | Sustainable Tourism |
|----|----------------------|
| Н | Housing |
| ED | Economic Development |
| Т | Transport |
| RA | Rural Activity Area |
| LH | Long Term Housing |
| L | |

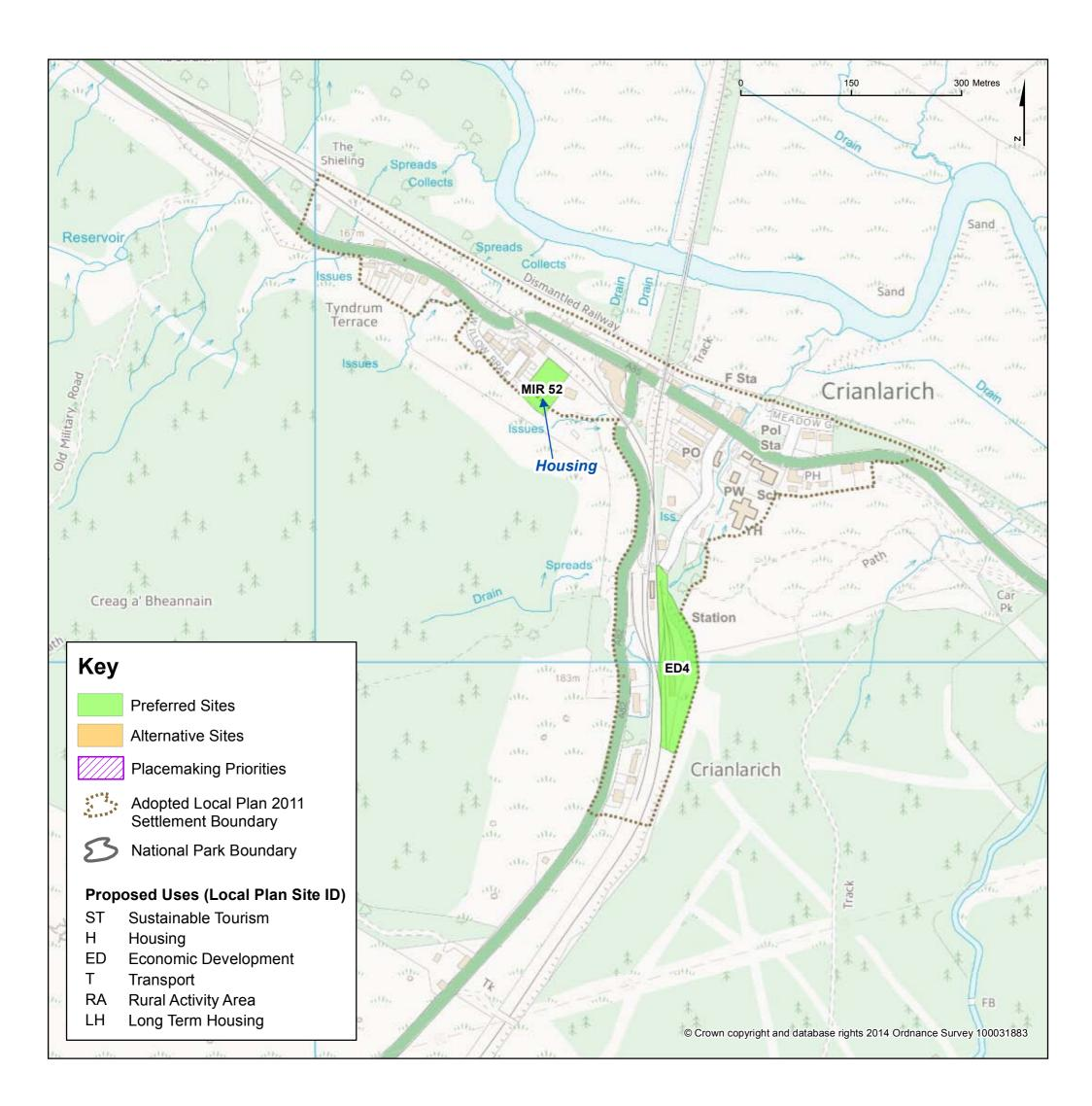
Map 6: Callander



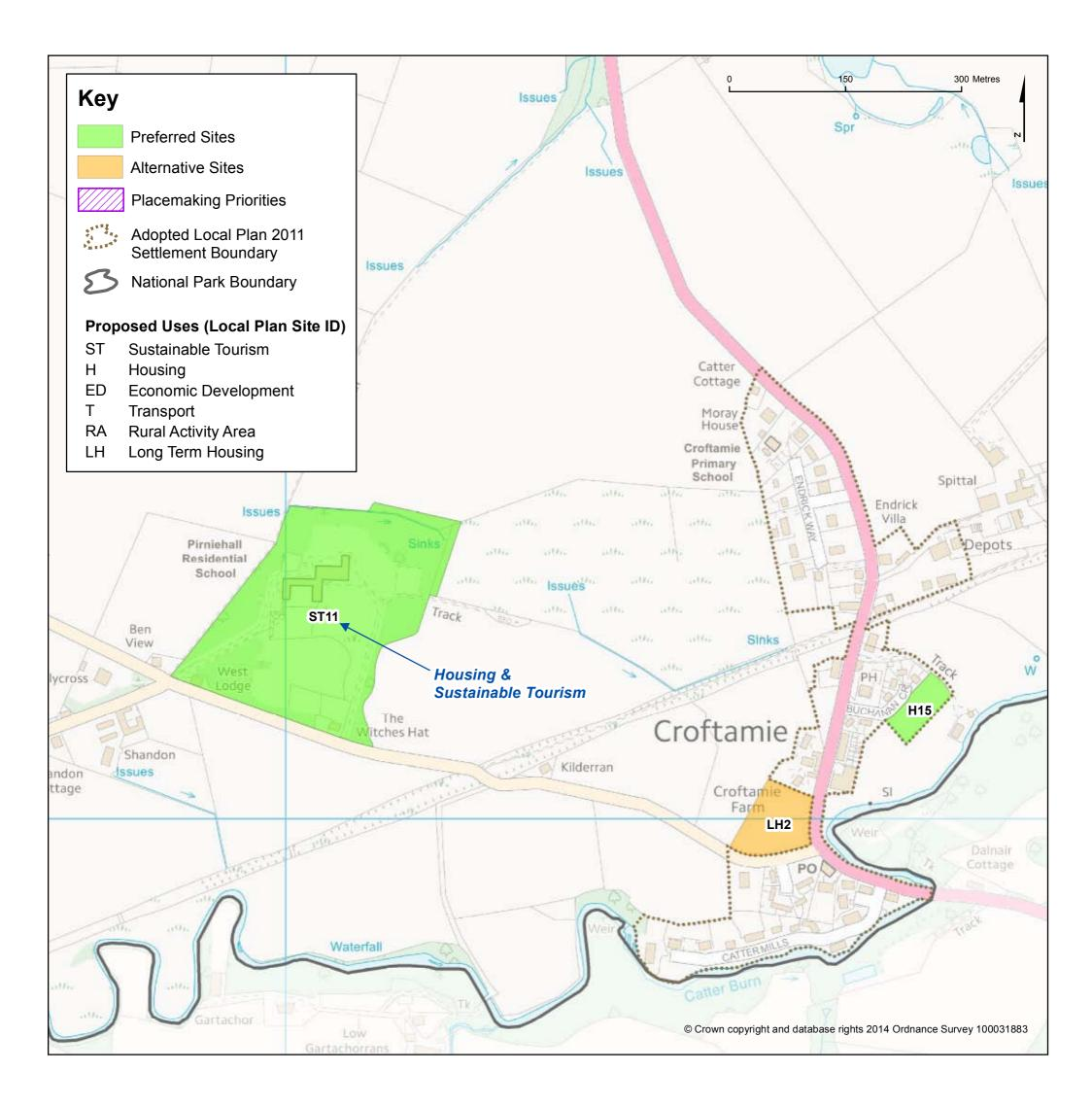




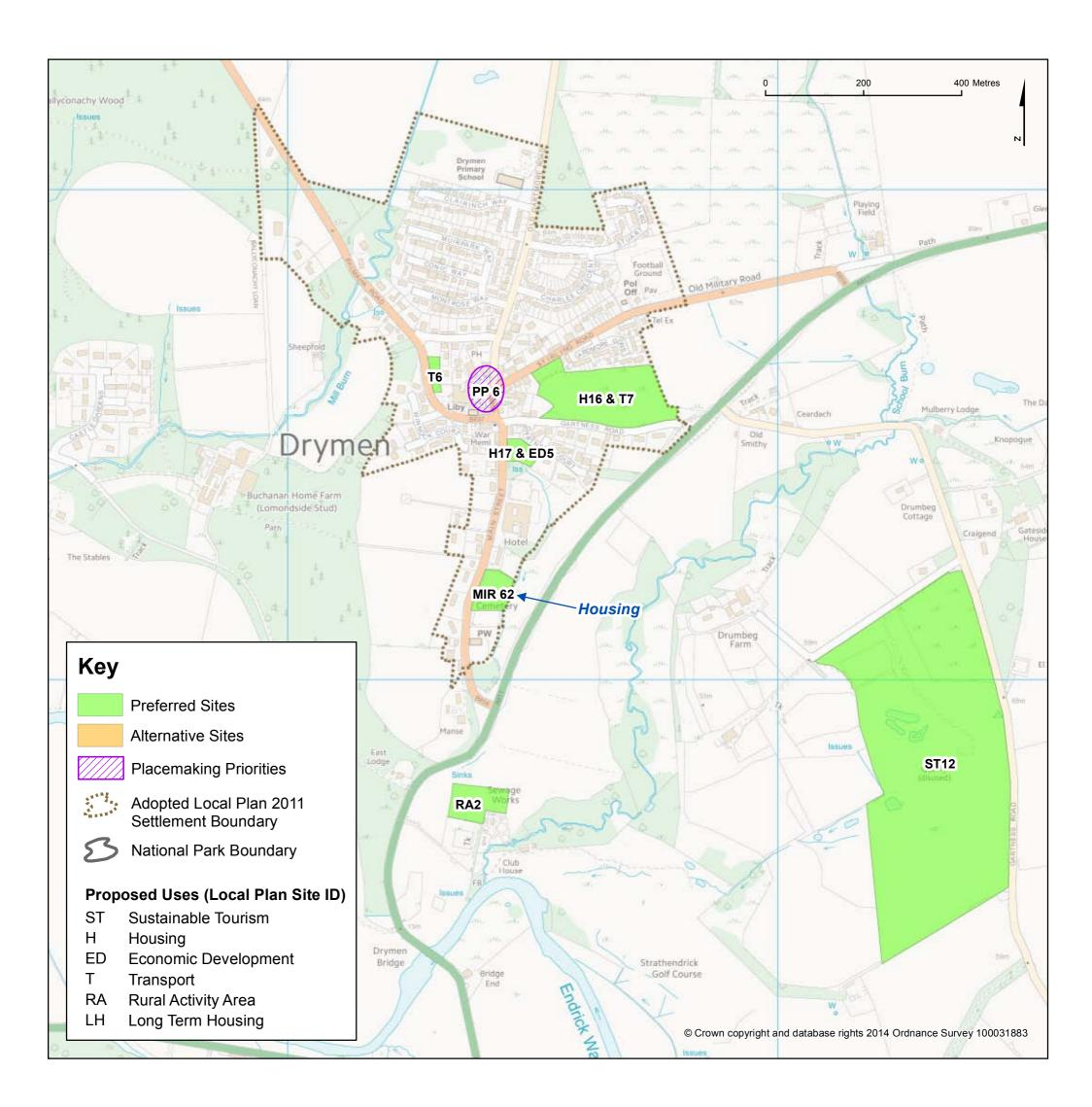




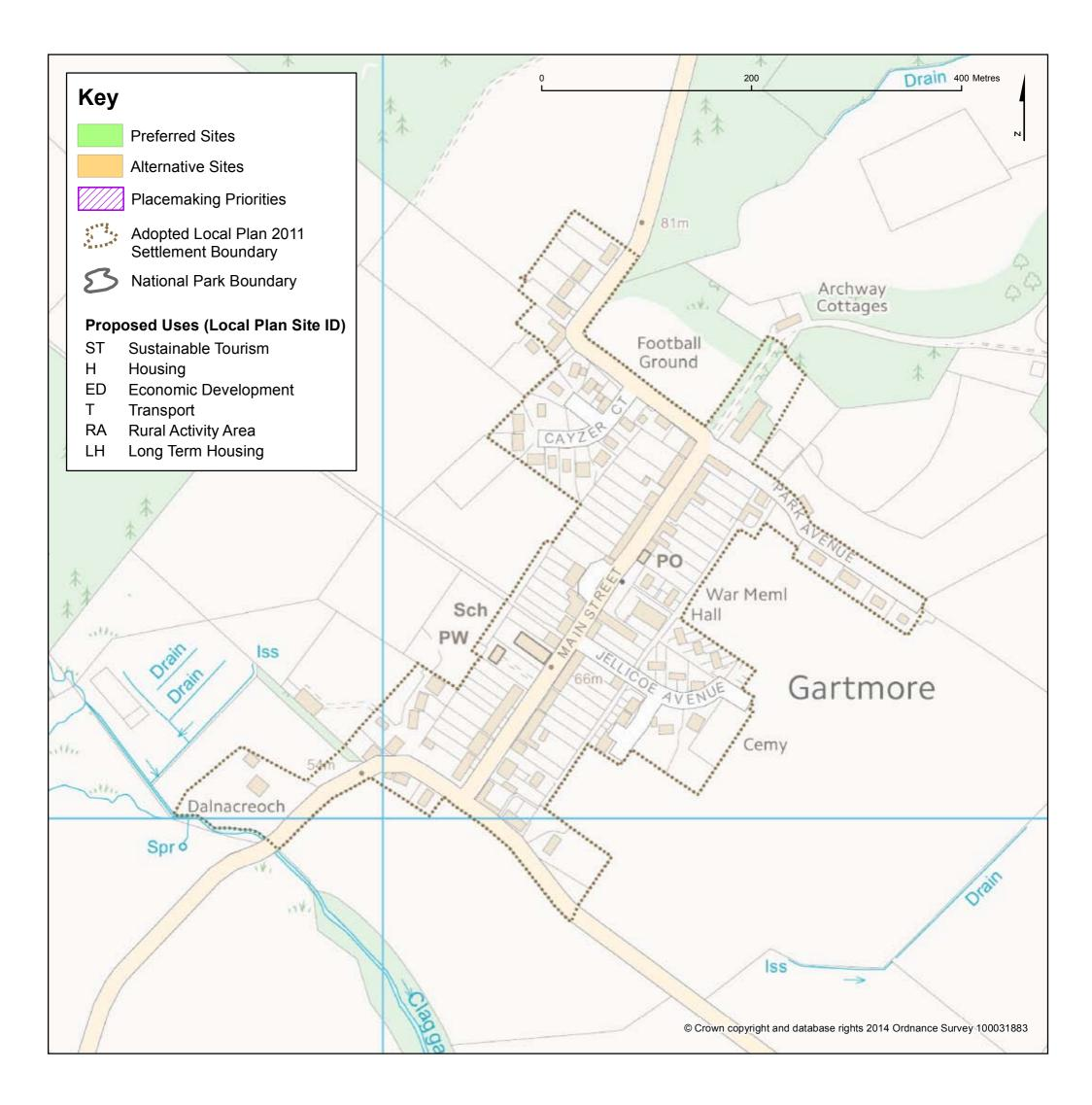
Map 9: Croftamie



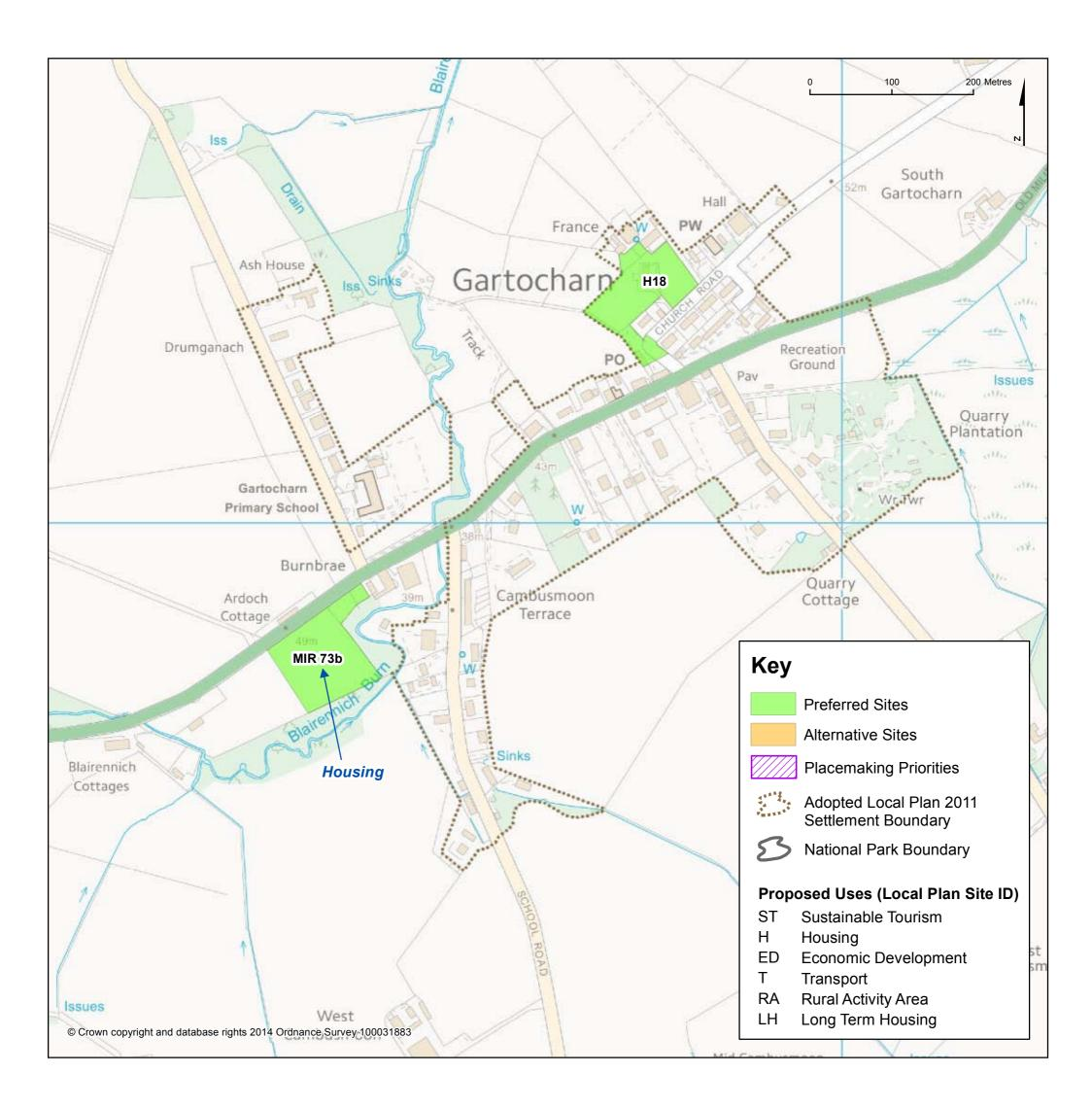




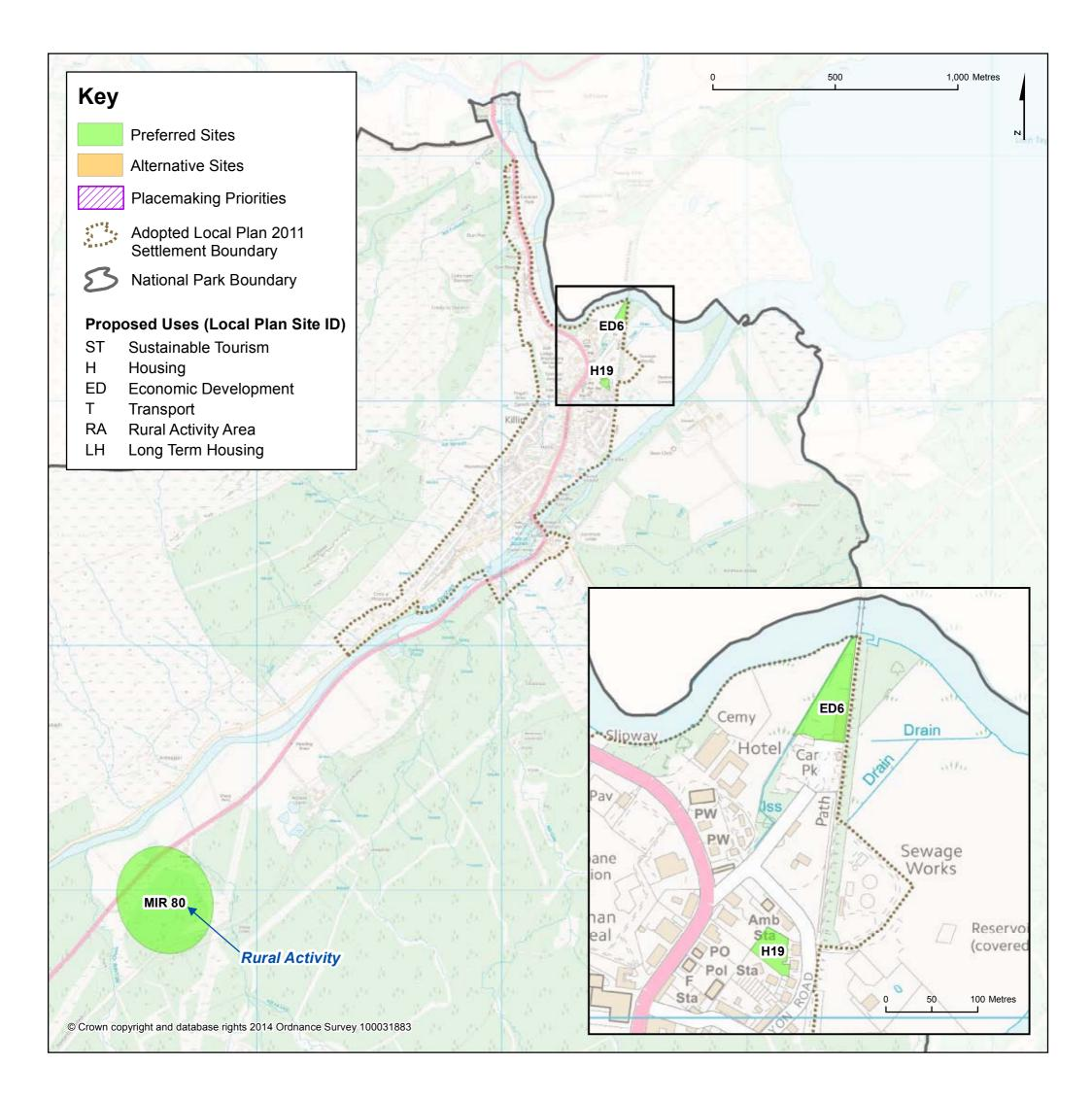
Map 11: Gartmore







Map 13: Killin



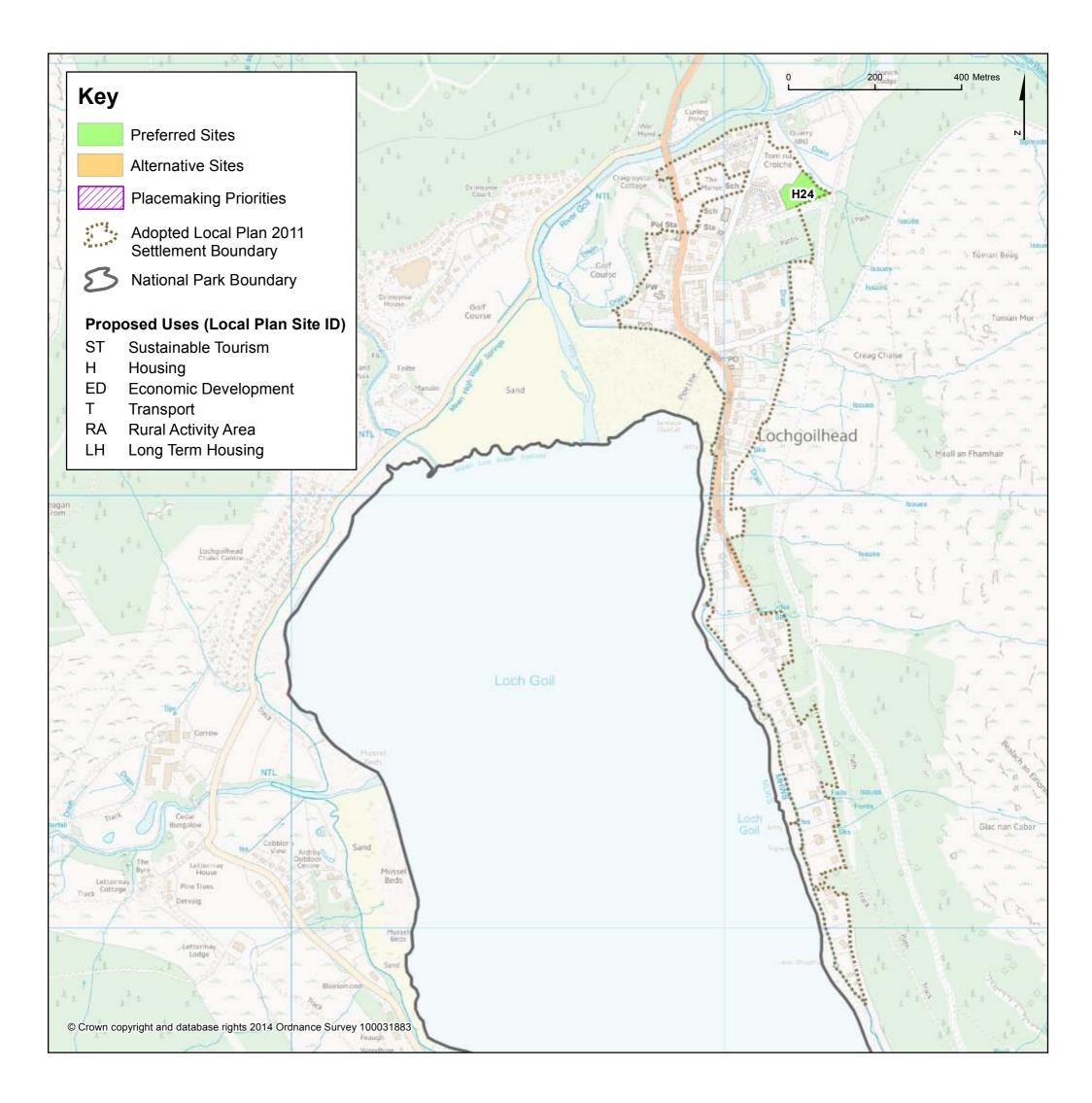




Map 15: Lochearnhead



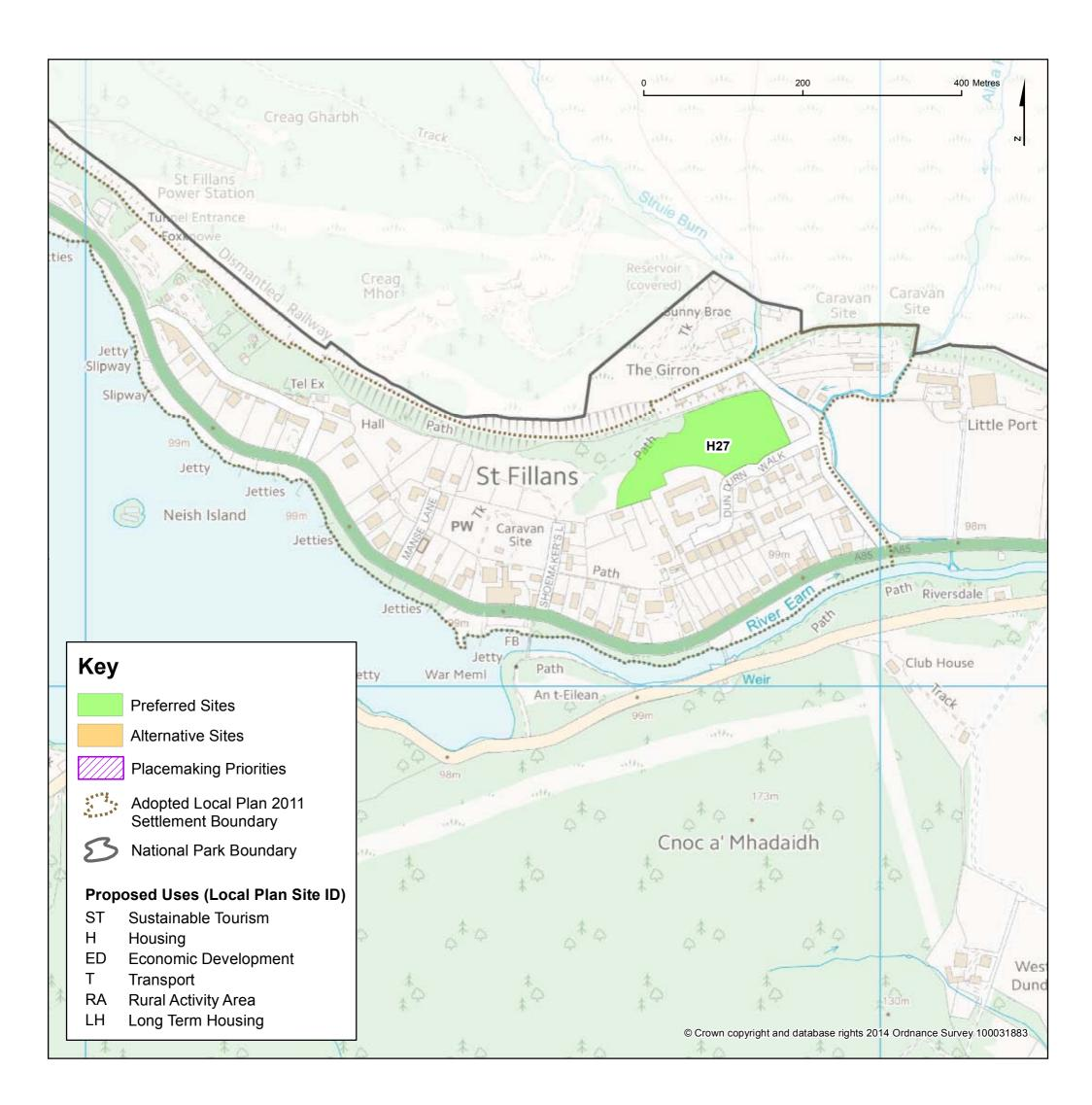
Map 16: Lochgoilhead



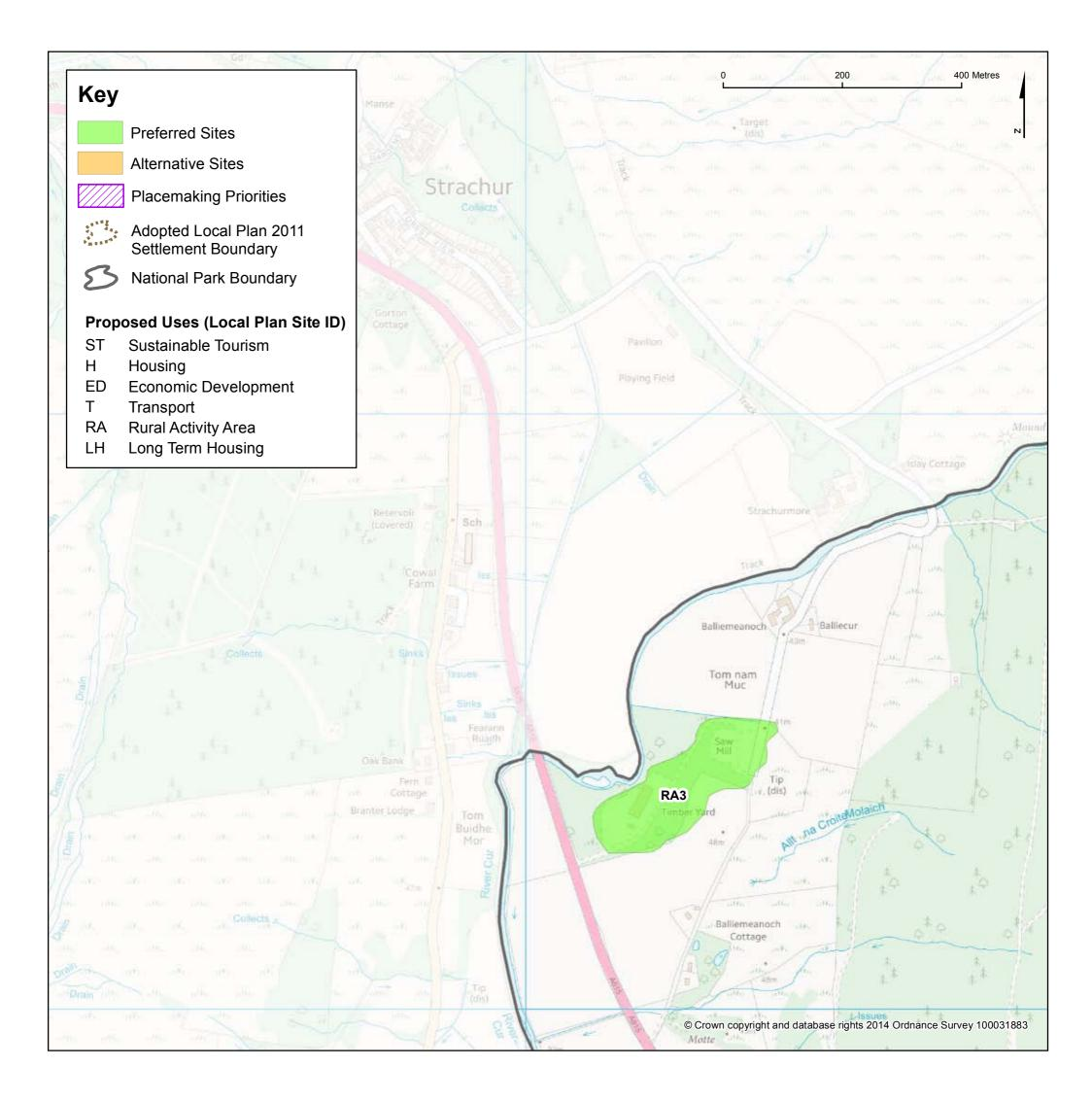
Map 17: Luss



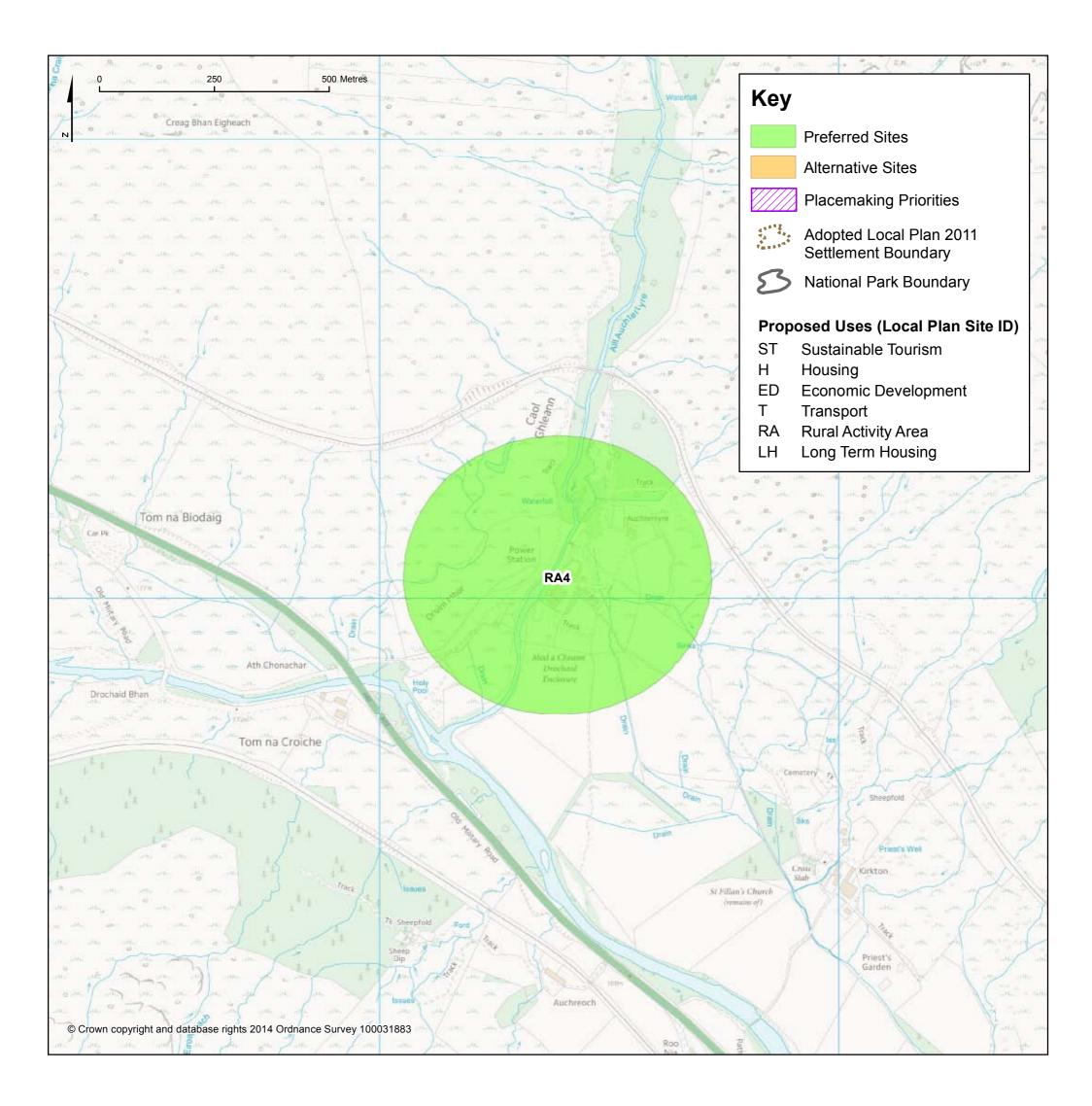
Map 18: St Fillans



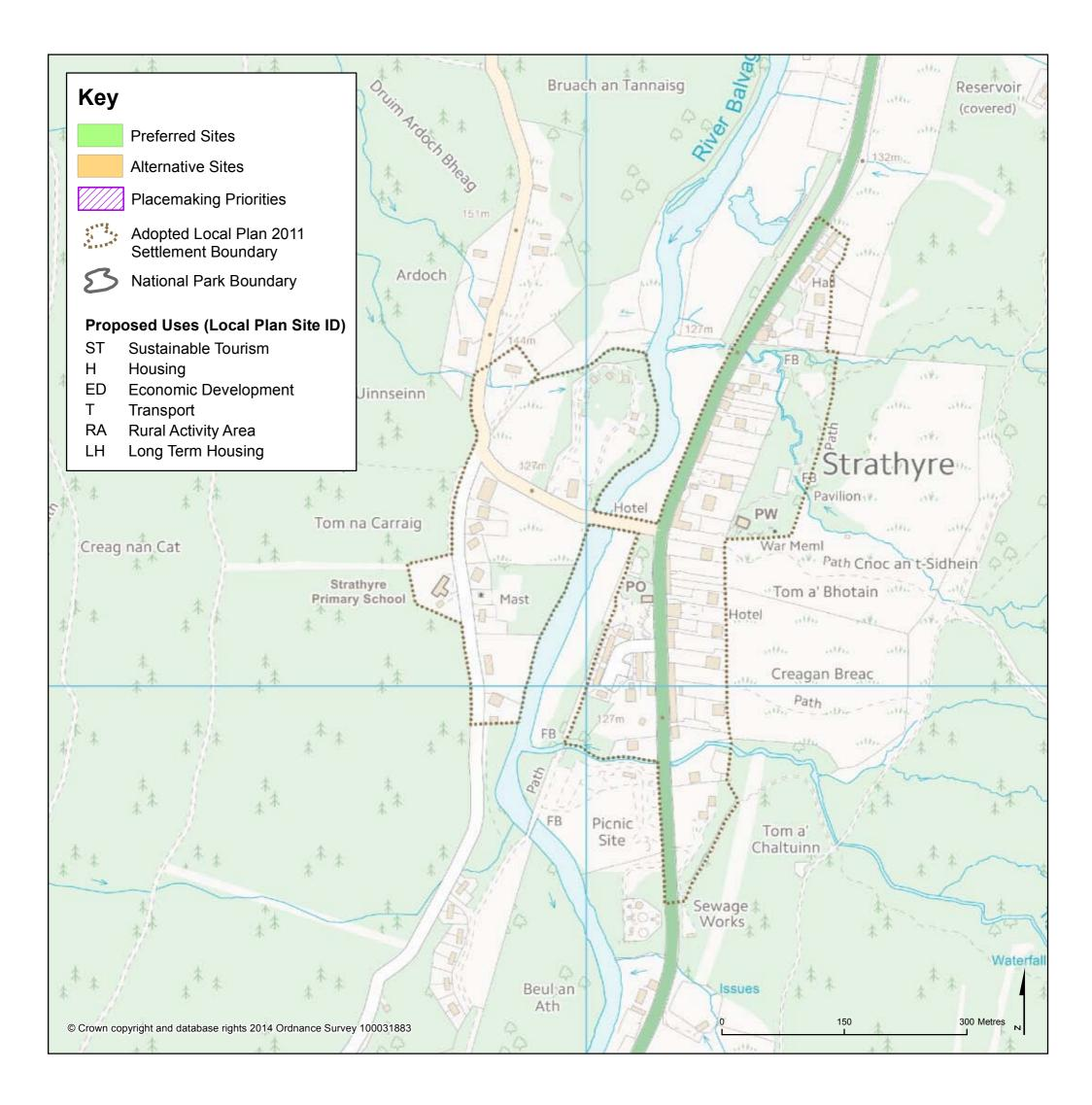
Map 19: Strachur



Map 20: Strathfillan



Map 22: Strathyre



Map 22: Tarbet

