

© Crown copyright and database rights 2016. Ordnance Survey 100031883

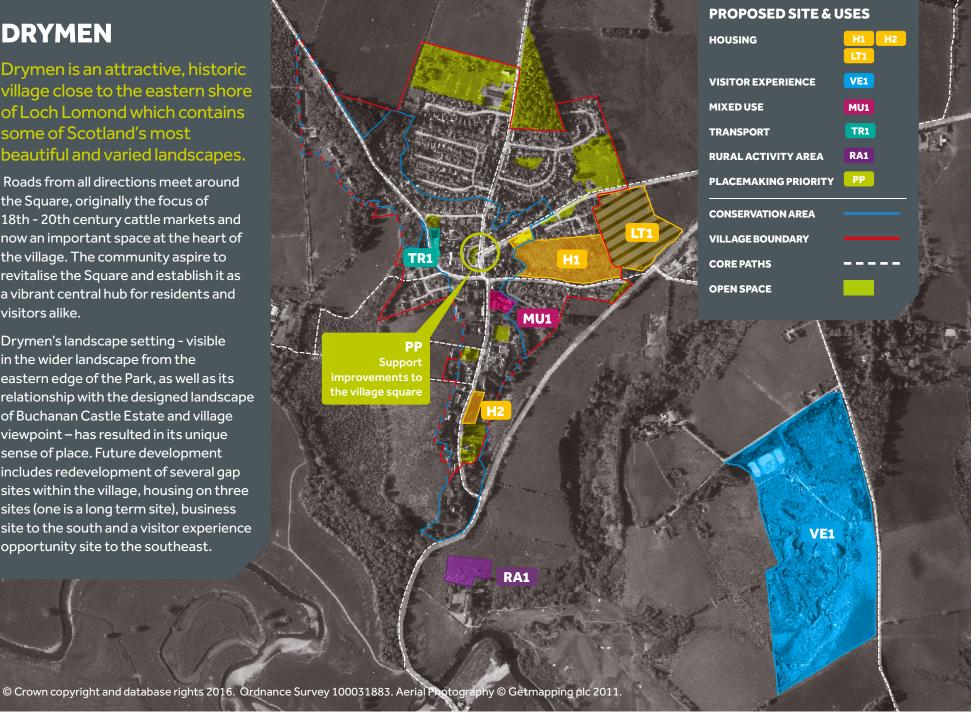
LIVE Park

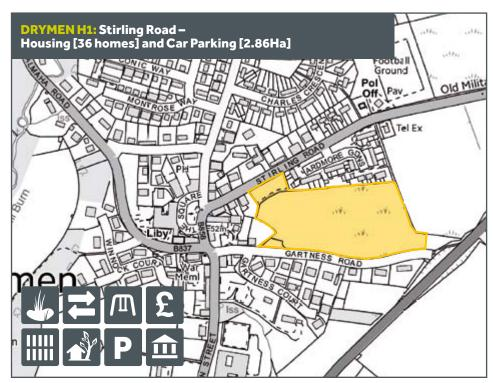
Local Development Plan

3.0 | PLACE

DRYMEN Drymen is an attractive, historic village close to the eastern shore of Loch Lomond which contains some of Scotland's most beautiful and varied landscapes. Roads from all directions meet around the Square, originally the focus of 18th - 20th century cattle markets and now an important space at the heart of the village. The community aspire to revitalise the Square and establish it as a vibrant central hub for residents and visitors alike. Drymen's landscape setting - visible in the wider landscape from the eastern edge of the Park, as well as its improvements to the village square relationship with the designed landscape of Buchanan Castle Estate and village viewpoint – has resulted in its unique

sense of place. Future development includes redevelopment of several gap sites within the village, housing on three sites (one is a long term site), business site to the south and a visitor experience opportunity site to the southeast.





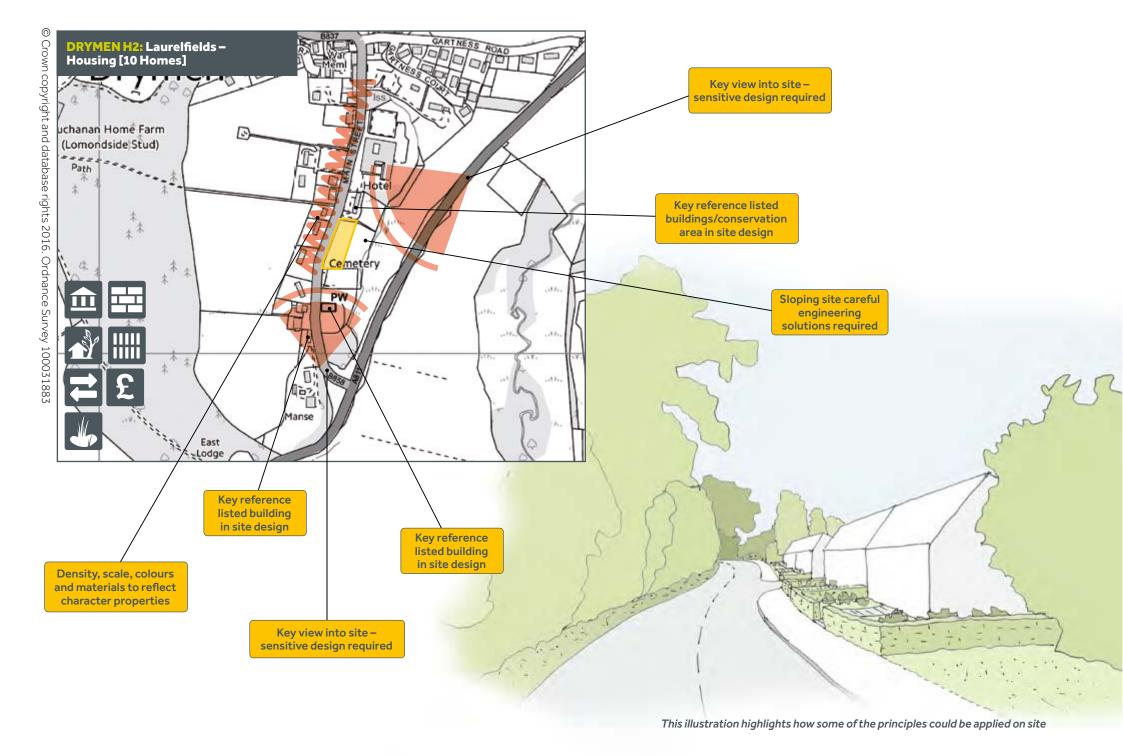


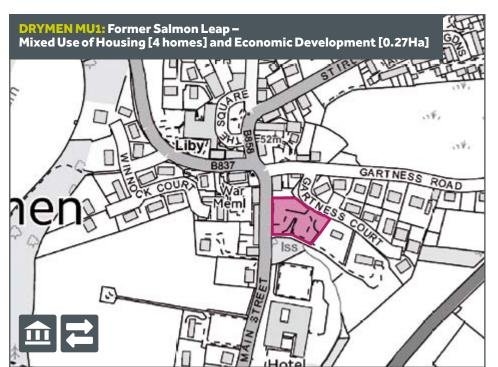
Local Development Plan Old Military Road 3.0 | PLACE Old Smithy 35 Drumbeg Cottage El Sub Sta Issues Quarry (disused) Issues 65

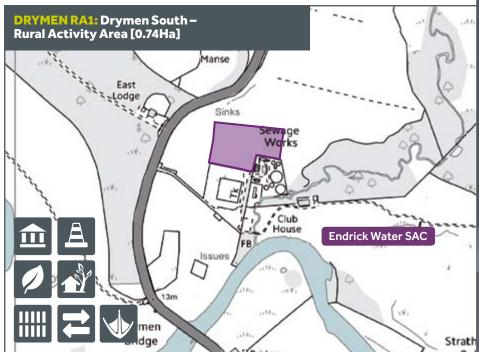
DRYMEN VE1: Drumbeg – Visitor Experience [18.89Ha]

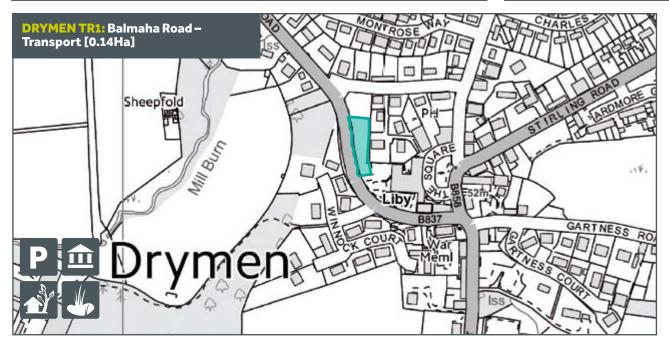
© Crown copyright and database rights 2016. Ordnance Survey 100031883

LIVE Park









© Crown copyright and database rights 2016. Ordnance Survey 100031883

LIVE Park

Local Development Plan

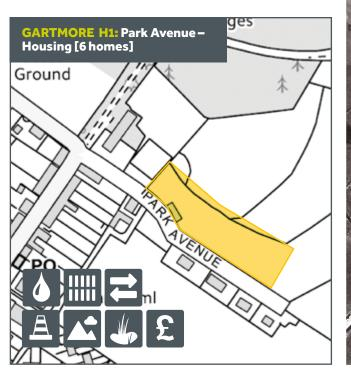
3.0 | PLACE

GARTMORE

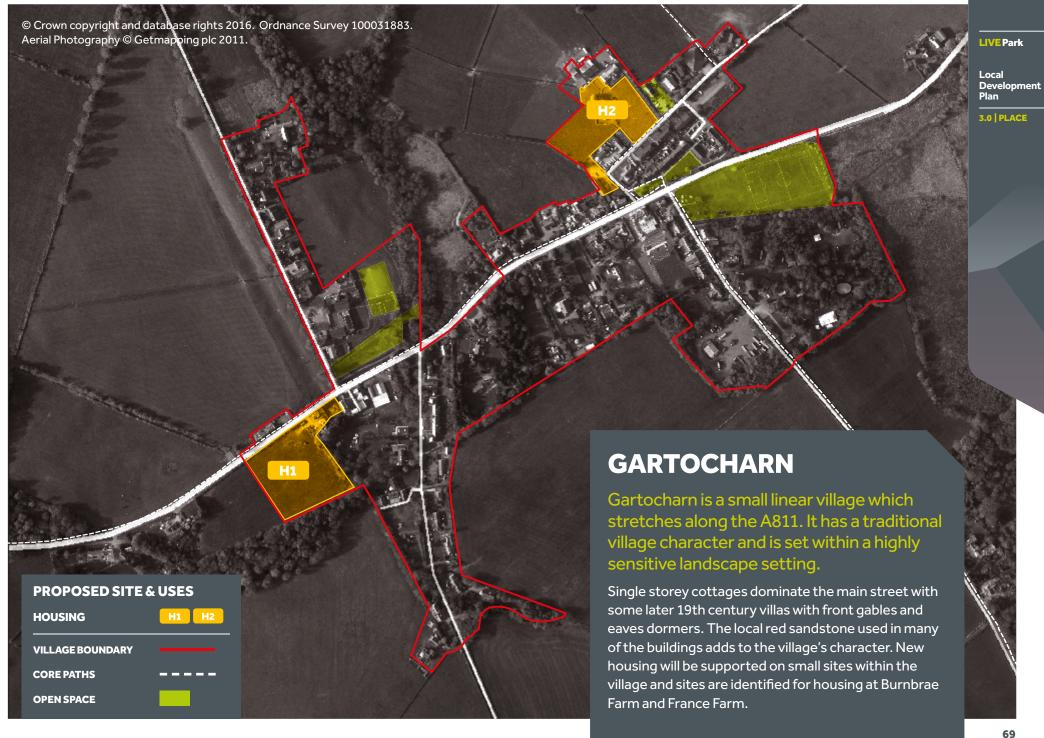
Gartmore is a picturesque estate village located on an elevated position within the landscape. Its steeply sloping Main Street is characterised by a tightly packed mix of traditional buildings, slate roofed with many painted white with black detail.

The historic street pattern has meant that recent developments have been restricted to sites at either end of Main Street and to the east. The new village hall sits on the Square which opens out at the top of the hill with the street continuing northward towards the Gartmore House gates.

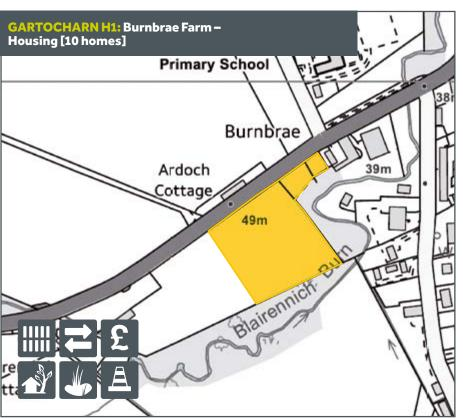
There may be opportunities for small infill development within the village or for development close to the village.

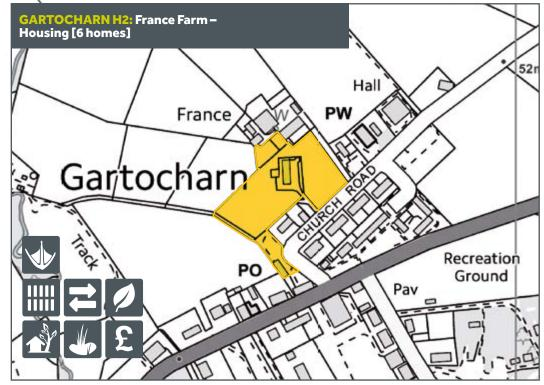












© Crown copyright and database rights 2016. Ordnance Survey 100031883

KILLIN

Killin is a highland village located within a magnificent natural setting created by the Falls of Dochart, Ben Lawers and the Tarmachan mountains.

Its character is derived from a mixture of 18th century cottages and Victorian villas, interspersed with unique churches, exceptional engineering structures and fine examples of corrugated iron buildings all centred on the sinuous main street which follows the line of the River Dochart.

Land for economic development and community uses is safeguarded around the Station Road depot area as well as additional land for economic development at the proposed Acharn Biomass Plant site located between the village and Lix Toll. This is an opportunity to utilise any surplus heat from the Plant for workspace for business and light industry uses.



LIVE Park

Local Development Plan

3.0 | PLACE

PROPOSED SITE & USES

ECONOMIC DEVELOPMENT ED1

RURAL ACTIVITY RA1

CONSERVATION AREA

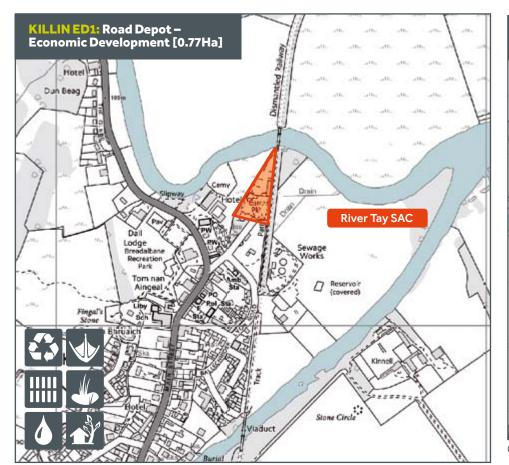
VILLAGE BOUNDARY

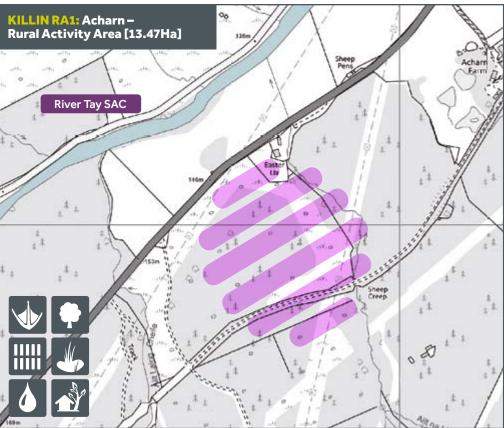
CORE PATHS

OPEN SPACE

RA1

© Crown copyright and database rights 2016. Ordnance Survey 100031883. Aerial Photography © Getmapping plc 2011.

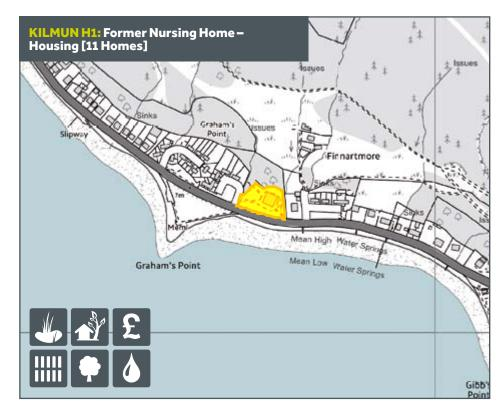


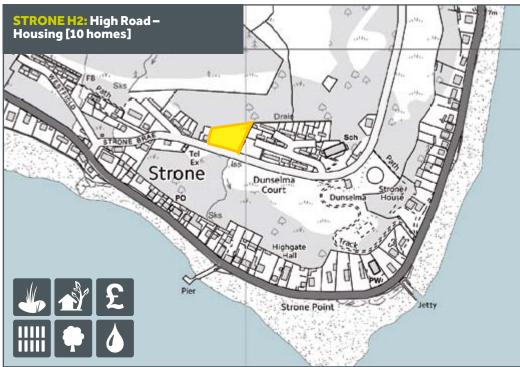


© Crown copyright and database rights 2016. Ordnance Survey 100031883

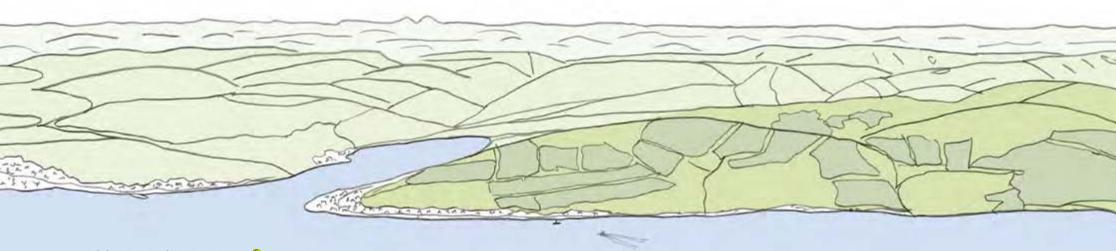


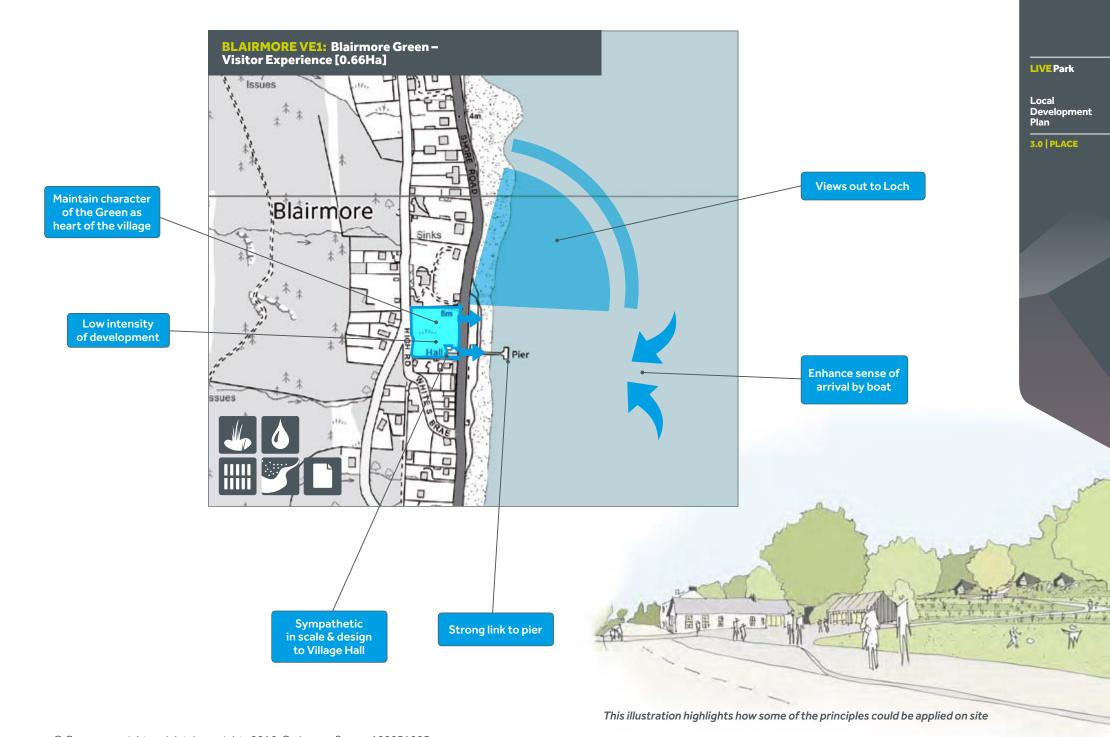
© Crown copyright and database rights 2016. Ordnance Survey 100031883. Aerial Photography © Getmapping plc 2011.

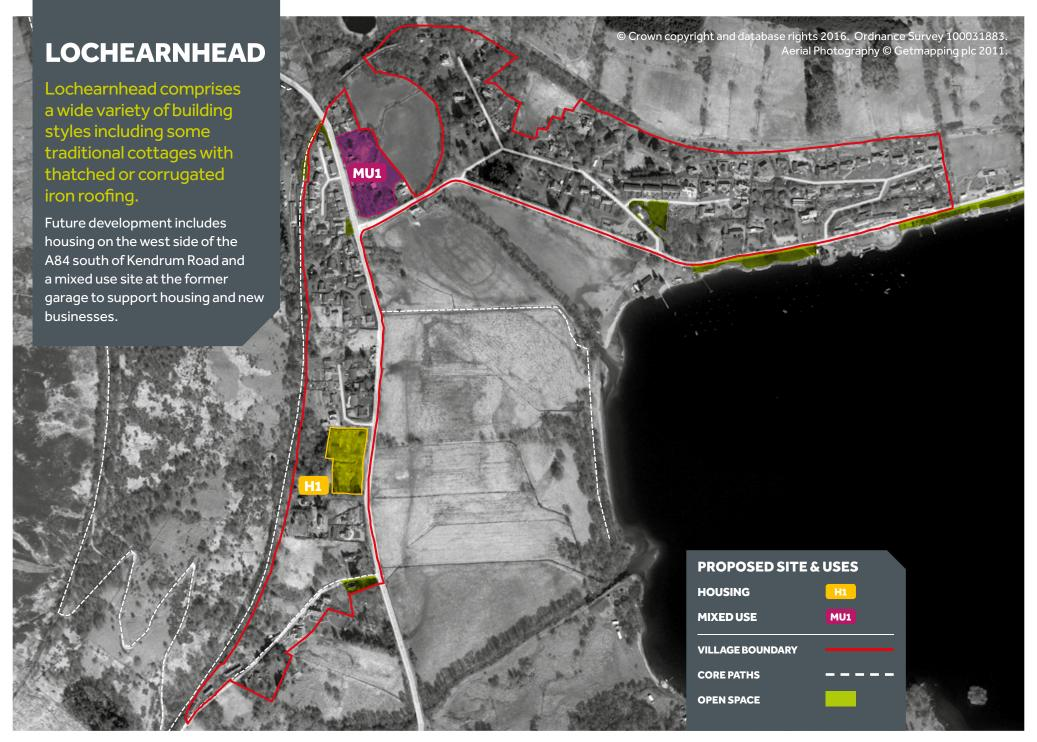


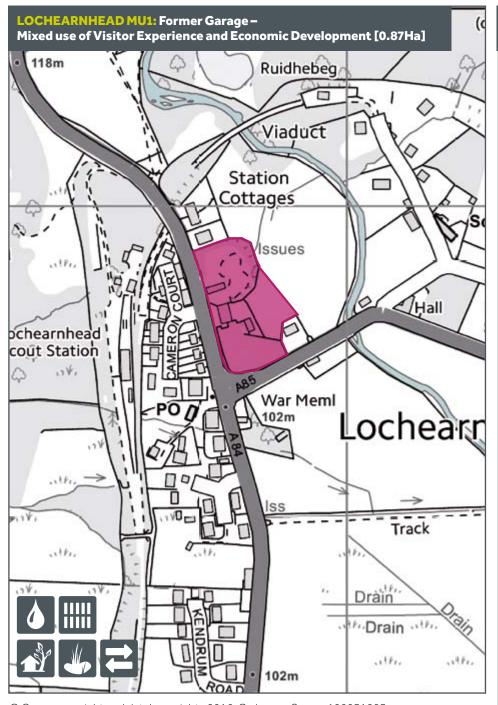


© Crown copyright and database rights 2016. Ordnance Survey 100031883





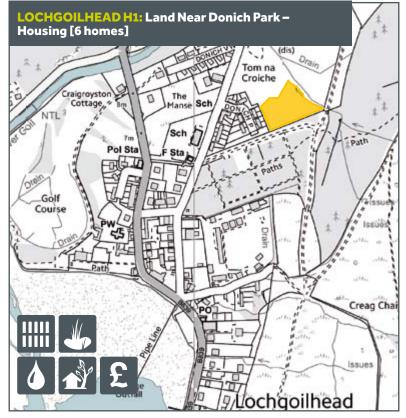




LOCHEARNHEAD H1: Former Holiday Centre -Housing [12 homes] **LIVE** Park Iss Local Development Plan Track Alfr. 1600 3.0 | PLACE 17 V, Dràin 17V, site. ProDrain Atte. 102m ROAD wife. SFee. Dam Drain Sks Drain Drain inv. B Drain Alfr. Sinks PW Issues die Cup-marked Stones Atte. witte. Kendrum Alfr. 11181

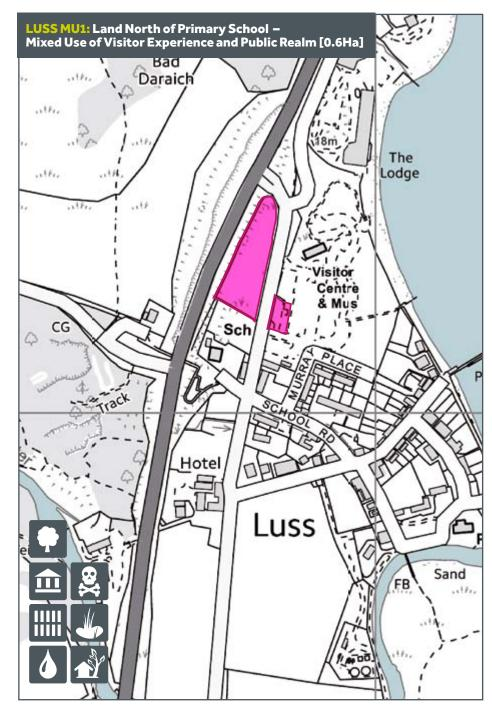
© Crown copyright and database rights 2016. Ordnance Survey 100031883



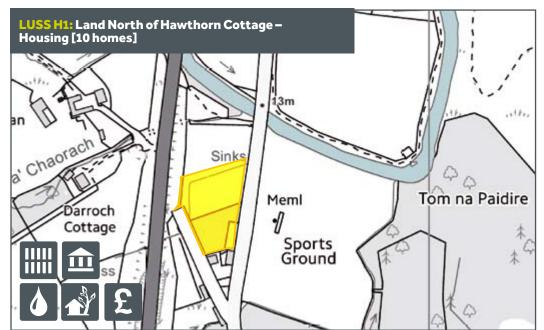


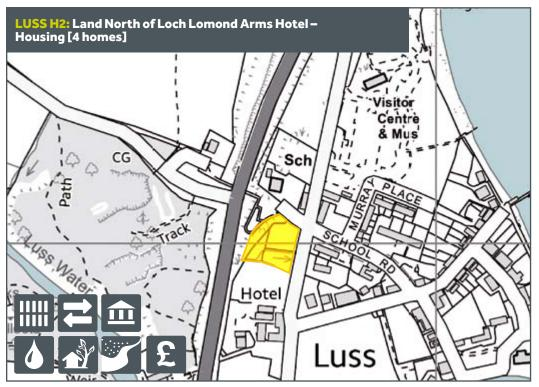
© Crown copyright and database rights 2016. Ordnance Survey 100031883

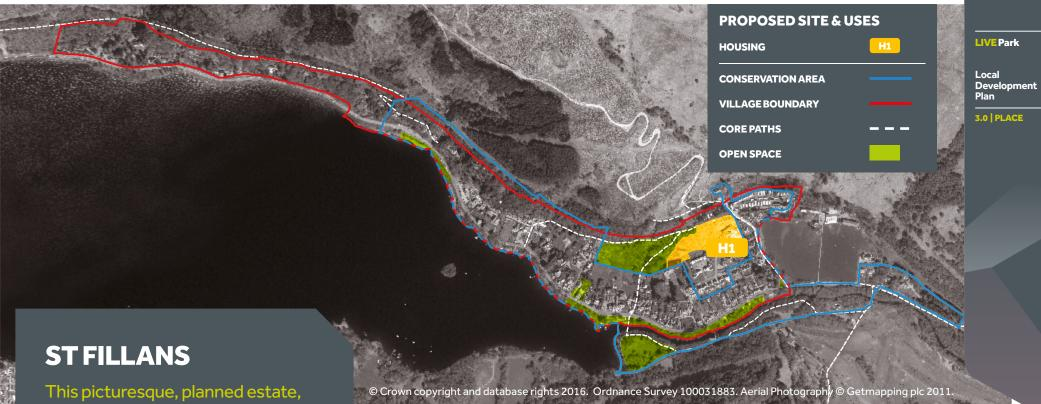




© Crown copyright and database rights 2016. Ordnance Survey 100031883

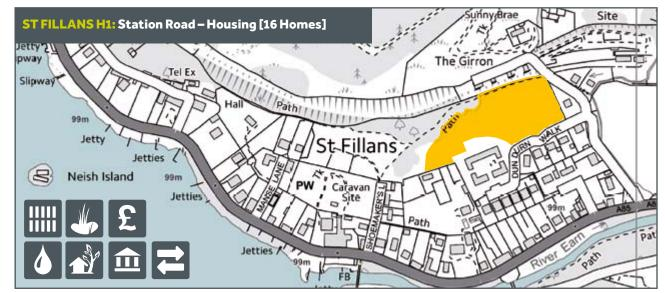






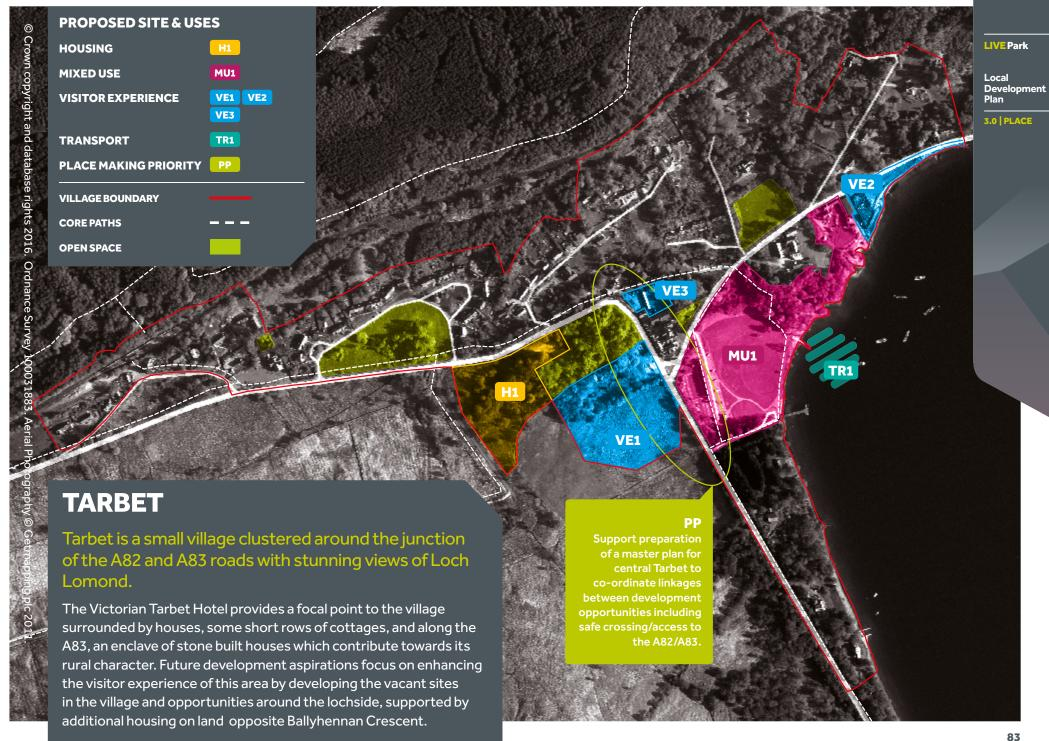
lochside village enjoys a spectacular landscape setting, and responds to the topography of its site in a sensitive and charming manner.

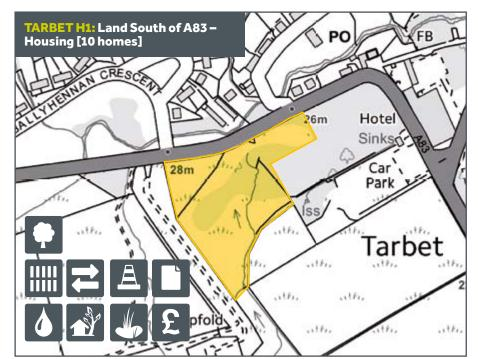
Its single sided main street is lined with a mixture of small cottages and later Victorian villas displaying traditional Perthshire details including tree trunk porches, overhanging timber eaves and decorative bargeboards. Future development is focussed on additional housing development and realising opportunities for the local community and businesses such as path improvements.

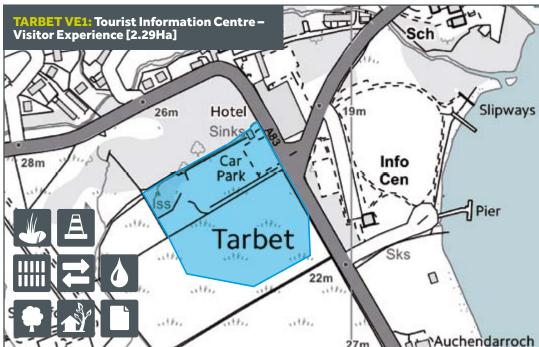


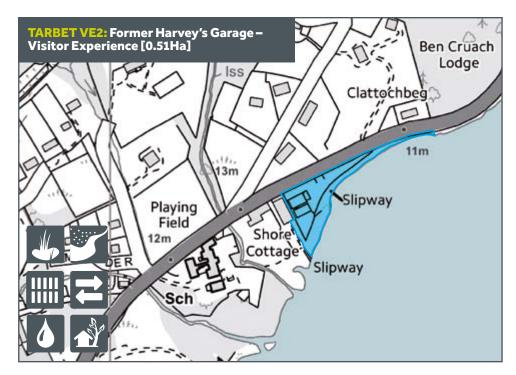
© Crown copyright and database rights 2016. Ordnance Survey 100031883

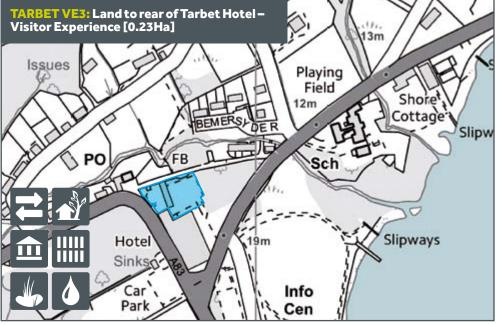




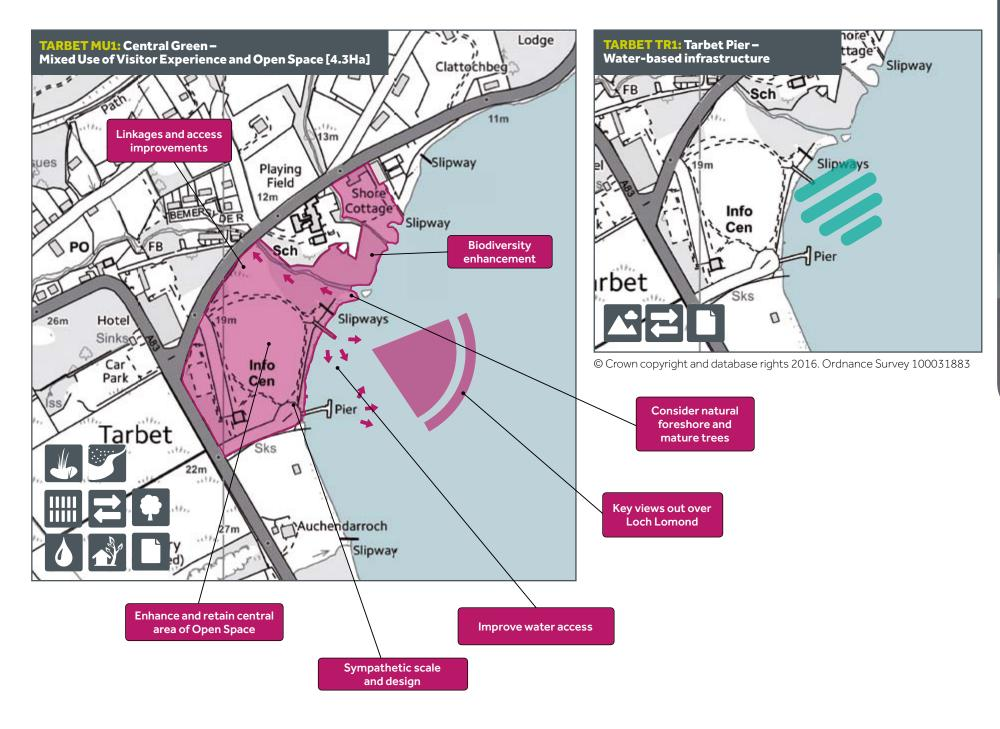








© Crown copyright and database rights 2016. Ordnance Survey 100031883

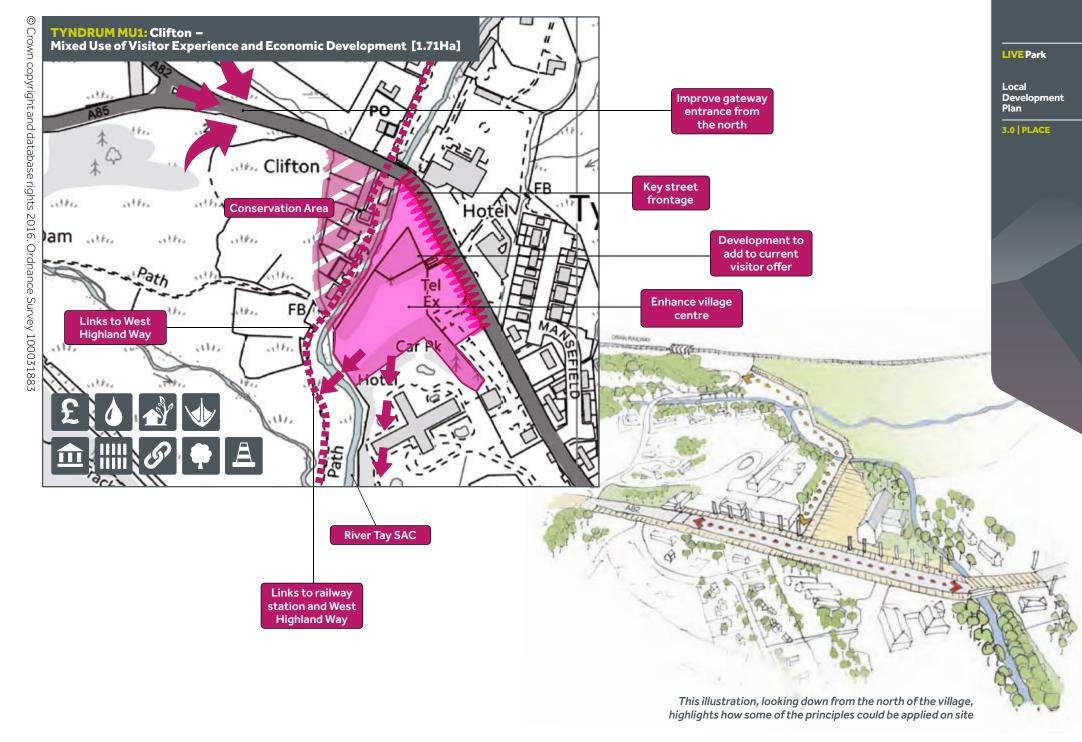


LIVE Park

Local Development Plan

3.0 | PLACE





RURAL ACTIVITY AREAS

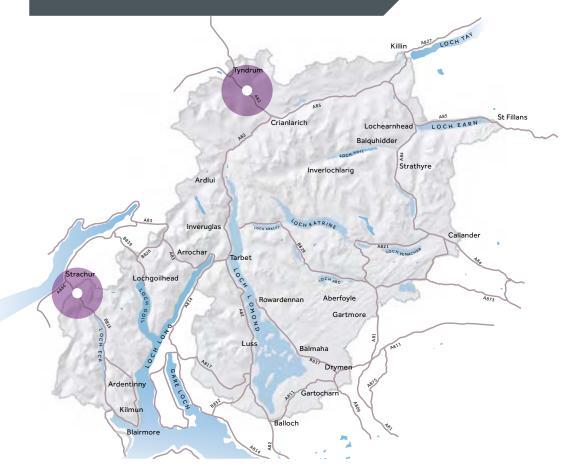
In addition to the sites in Crianlarich, Tyndrum and the Cowal villages, these additional opportunities are identified.

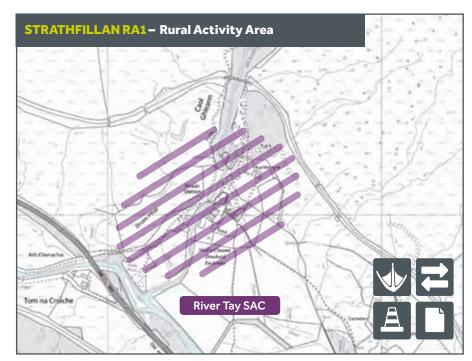
Strathfillan

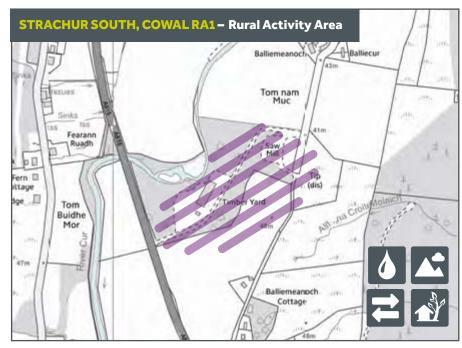
Economic activity in association with Scotland's Rural Research centre at Auchtertyre and Kirkton Farms.

Strachur South

New and expanded rural businesses at the Sawmill at Balliemeanoch.







© Crown copyright and database rights 2016. Ordnance Survey 100031883