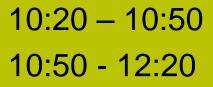


Your Park Transforming our lochshores

Agenda

- Your Park presentation
- Discussion:
 - Delivering new camping facilities (30 minutes)
 - Proposed camping byelaw
 - management zones (30 minutes)
 - The scope of the proposed byelaw (30 minutes)
- Discussion:
 - Consultation, timetable and next steps
- AOB


12:20 – 12:50 12:50 – 13:00





Our vision





...lots of activities for everyone on and around the Park's Lochs...

...a variety of high quality sites for tents and campervans...

...for people from all backgrounds to enjoy...

...all at a reasonable cost

Getting the mix right





Our consultation – two parts



- Non-statutory
 - Proposals for developing camping facilities
 - Invite interest to propose sites
- Statutory (National Parks (Scotland) Act 2000)
 - Proposed Byelaws
 - Proposed areas for byelaws

To Fort This map gives a general KILLIN LOMOND overview of the three Tyndrun proposed zones our consultation will cover. For a detailed look at the Lach Lochearnhead zone maps please go to www.thisisyourpark.org.uk Strathyr Ardle Map A Proposed Stronachlacha Management Loch Ke Lock Arklet B Brackling Falls Inversnaid CALLANDER Zones Ardgarta Tarbel Strachu Lochgoilhead ABERFOYLE A873 2 Glenbrant Ghen Luss Buchlyvie Loch Eck West Loch Lomond Ardenting Croftamie Gartocha **East Loch Lomond** tioer Finin BALLOCH Kilcreg Wider Trossachs Firth of Clyde DUNCON 0 DUMBARTON

Opportunity for more camping provision





A. Motorhome overnight bays



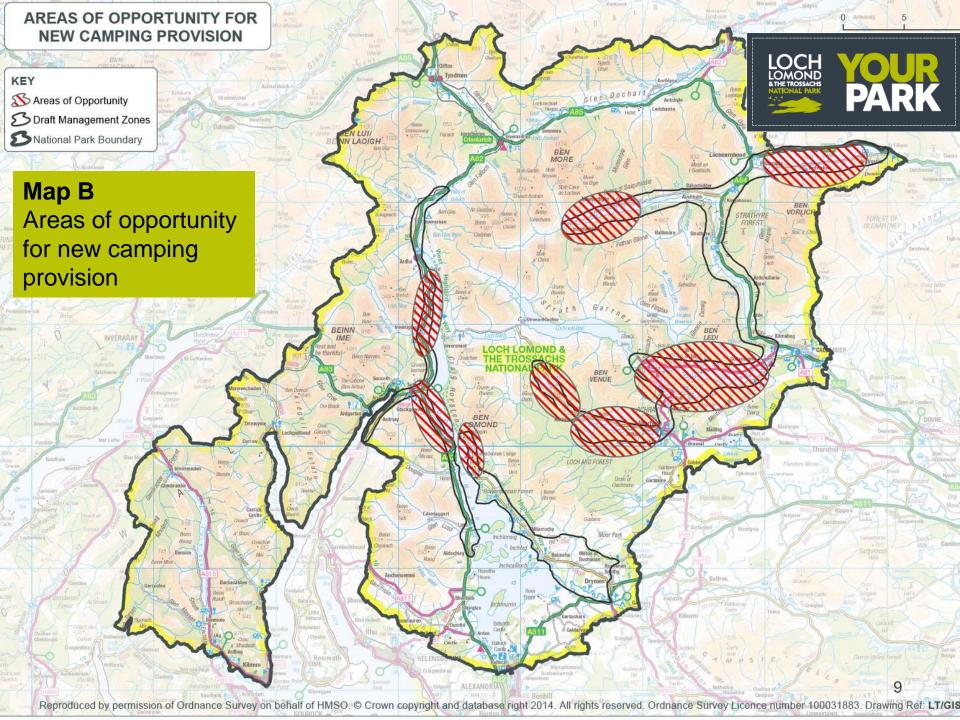
B. 5-10 pitches





D. Seasonal private landowners 🚽





Working with landowners



- Forestry Commission Scotland
- Transport Scotland
- Private sector landowners





Consulting on camping provision



- Gather feedback on:
 - Should we invest in improving the range of camping provision in these zones?
 - Are these areas within the zones broadly the right places to be investing in improving camping provision?
- Call to landowners for sites suitable for camping provision
- Call for interest in getting involved in setting up/ running new camping facilities

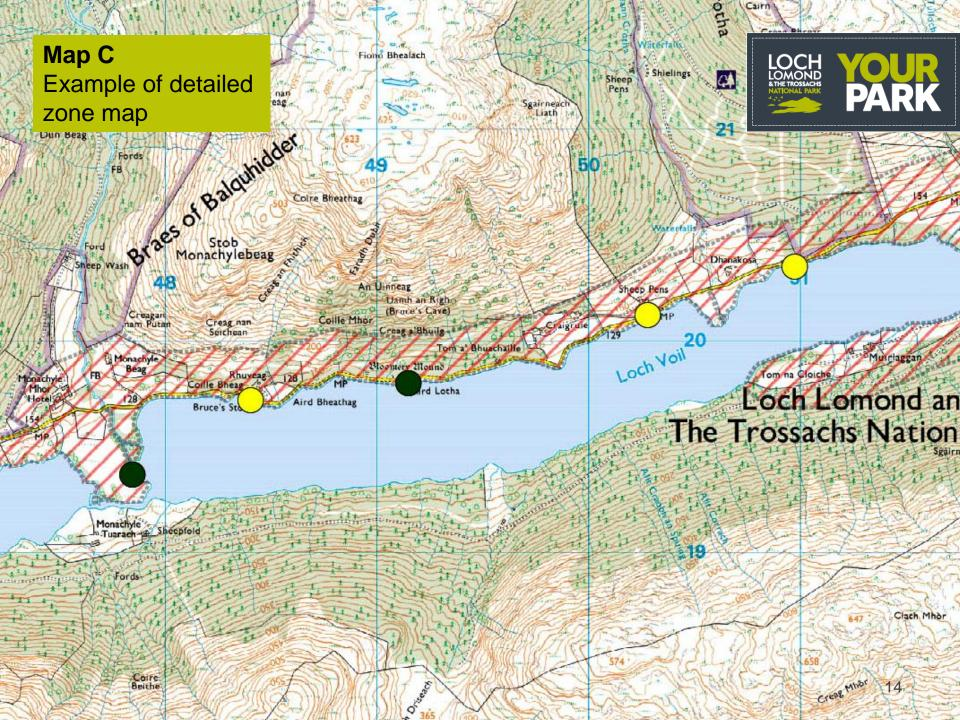
Consulting on camping management zones



Areas proposed where:

- Patrolling survey evidence shows significant issues
- Lochsides accessible by car 200m buffer
- Displacement can be anticipated
- Zones linked to improve public coherence

To Fort This map gives a general KILLIN LOMOND overview of the three Tyndrun proposed zones our consultation will cover. For a detailed look at the Lach Lochearnhead zone maps please go to www.thisisyourpark.org.uk Strathyr Ardle Map A Proposed Stronachlacha Management Loch Ke Lock Arklet B Brackling Falls Inversnaid CALLANDER Zones Ardgarta Tarbel Strachu Lochgoilhead ABERFOYLE A873 2 Glenbrant Ghen Luss Buchlyvie Loch Eck West Loch Lomond Ardenting Croftamie Gartocha **East Loch Lomond** tioer Finin BALLOCH Kilcreg Wider Trossachs Firth of Clyde DUNCON 0 DUMBARTON



Byelaws will cover:



Responsible Behaviour

Cause damage to the area, injury or disturbance to wildlife through litter, fires, irresponsible parking

Camping

To regulate when and where you can camp Based on East Loch Lomond model – with adaptations

Managing Laybys

To manage appropriate use and prevent all-summer encampments

Opportunities for serviced provision







Byelaws drafting



- Using our experience from East Loch
 Lomond and Loch Lomond byelaws
- Input and advice from:
 - Legal team
 - SNH access advisors
 - Transport Scotland





Byelaw questions



- Extent of Camping Management Zones
- Scope of byelaws

Informal engagement 'Listening' phase



Communities

- Met with the 10 Community Councils within zone areas
- Impatient for action

Park Authority messages

- Must stay involved as advocates
- Need to be open to supporting managed provision

Landowners

Accept the need for action and interested in collaboration

Partners

- Broadly supportive
- Need to develop carefully crafted public narrative



Public and media engagement to date

Who are we talking to?

Our own staff and Board **Our partners & stakeholders** Our communities **Our local businesses Our visitors** NGOs/interest groups and of course, the media

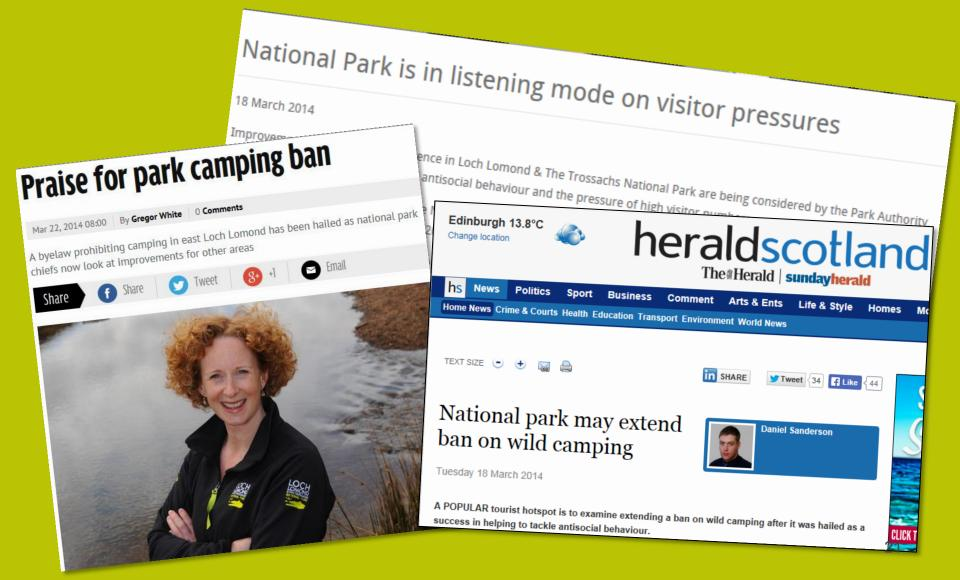


uence

nfluence

Phase 1: National Park is in 'Listening Mode'





Phase 2: Evidence gathering and sharing the problem





Frazer @sustscot - Aug 12

MT @cleanupscotland Abandoned tents. Litter. Fire damage. We think it's disgraceful, don't you? #thisisyourpark ow.ly/Af6Uf

• Flickr



Favorited by Fiona Logan and 2 others Lomond & Trossachs @lomondtrossachs - Aug 13 Which version of #LochAchray do YOU prefer? #thisisyourpark Shocking video footage: flickr.com/photos/lltnpa/... pic.twitter.com/QY6PD8T1P9



FAVORITES RETWEETS 9



Phase 2: Evidence gathering and sharing the problem





Good Morning Scotland

> FIONA LOGAN Loch Lomond and Trossachs National Park

> > LOCH

BBC REPORTING SCOTLAND

'Your Park' explained



- Loch Lomond & the Trossachs is a National Park: that means it's yours and mine to enjoy, and also to respect
- We all have a right to enjoy the special experience of our National Park, so long as we leave no trace of our visit so that it's there for future generations to enjoy too
- This is **YOUR** Park: enjoy it and respect it

Phase 3: Introducing 'Your Park'







Transforming

our lochshores

Phase 4: Your Park, Your Say







Timeline and next steps

Timeline



Key Milestone	Due date
NP Board approval	06 Oct 2014
Public consultation launch	13 Oct 2014
Public consultation ends	12 Jan 2015
Analyse responses/prepare final	12 Jan 2015 –
Board report.	12 Feb 2015
Board meeting approval to submit	23 Feb 2015
byelaws to Minister	
Minister 30 day consultation	March 2015
Minister decision	May 2015
Final NP Board approval	May 2015
Commence implementation	Jun 2015 –
	Mar 2016

Next steps: Byelaw implementation



Preparatory Work

- Regulatory systems for enforcement including police and procurator fiscal liaison arrangements.
- Operational patrolling plans, staffing resource and seasonal recruitment (inc Policing Plan with Police Scotland).
- Camping permit admin procedures and supporting systems
- Training for frontline staff dealing with public
- Training and briefing for administrative staff dealing booking systems and enforcement recording systems.

Next steps: Camping/ motorhome provision



- Campsite investment plan (5 year programme)
- Site development designs and plans Phase
- Negotiation of leases or other with landowners
- Procurement and permissions
- Construction
- Development of business models and identify commercial partner/operators

Next steps: Communications Infrastructure



- Signage plan; key sites, thresholds and hubs, (anticipate over 200 required)
- Local Roads Authority and Transport Scotland and consents for road verge signage
- Procurement and installation of signage




Next steps: Communications and public information

- Promotional materials developments: brand, booklets, leaflets, info panels, web and social media.
- Design and procurement of materials
- Media promotion and marketing
- Direct face to face communications with campers pre byelaws (summer 2015)
- Community/landowner/stakeholder information and briefing sessions

East Loch Lomond Camping Byelaws 2011





Next steps: Senior Partners



- CEO/Director presentations pre-6th October
 - SNH
 - Forest Enterprise/FCS
 - Transport Scotland
 - Police Scotland
 - SEPA



Discussions

- Delivering new camping facilities
- The proposed camping byelaws
- Consultation, project timetable and next steps